

Report on Preliminary Site Investigation (Contamination)

Proposed Unit Development 3 Ellis Street, Chatswood

> Prepared for MPG AU Pty Ltd

Project 91234.00 December 2017



Douglas Partners Geotechnics | Environment | Groundwater

Document History

Document details

Project No.	91234.00	Document No.	R.002.Rev0
Document title	Report on Preliminary	Site Investigation (Contamination)
	Proposed Unit Develo	pment	
Site address	3 Ellis Street, Chatswe	ood	
Report prepared for	MPG AU Pty Ltd		
File name	91234.00.R.002.Rev0)	

Document status and review

Status	Prepared by	Reviewed by	Date issued
Revision 0	Michael Gawn	Chris Bozinovski	15 December 2017

Distribution of copies

Electronic	Paper	Issued to	
1	0	Wesley Chong, MPG AU Pty Ltd	
	1	1 0	

The undersigned, on behalf of Douglas Partners Pty Ltd, confirm that this document and all attached drawings, logs and test results have been checked and reviewed for errors, omissions and inaccuracies.

Signature	Date	
Author	15 December 2017	
Reviewer	15 December 2017	



Douglas Partners Pty Ltd ABN 75 053 980 117 www.douglaspartners.com.au 15 Callistemon Close Warabrook NSW 2304 PO Box 324 Hunter Region Mail Centre NSW 2310 Phone (02) 4960 9600 Fax (02) 4960 9601



Executive Summary

This report presents the results of a preliminary site investigation (PSI) for contamination undertaken for the proposed unit development at 3 Ellis Street, Chatswood. The area of assessment comprises Lots 21 and 22 in DP 3559.

The assessment comprised a brief desktop review of site history, site inspection by a senior engineer, limited intrusive investigation and testing of selected samples for a range of potential contaminants.

The assessment has been undertaken with reference to the National Environment Protection (Assessment of Site Contamination) Measure 2013 and NSW EPA "Guidelines for Consultants Reporting on Contaminated Sites".

The results of the historical aerial photo review have identified that the main potential for contamination at the site is from possible importation of filling and demolition of previous buildings on the site.

Ten (10) soil samples (including one field replicate) were analysed for a range of potential contaminants and compared against NEPM for Health Based Investigation / Screening Levels, Ecological Investigation / Screening Levels for residential land use.

The samples tested were below the relevant criteria for Health investigation and screening levels, Ecological investigation and screening levels and total petroleum hydrocarbon management limits.

The soil samples tested also recorded contamination concentrations below the maximum concentrations for General Solid Waste after leachate testing. The filling may also be suitable for classification as Excavated Natural Material (ENM), although further sampling and testing would be required once further details of the proposed earthworks are known.

Based on the results of the preliminary assessment, the site is generally considered to be suitable for the proposed development from a contamination perspective, subject to appropriate inspections, assessment and management during construction, due to the potential for variable fill materials to be present within the site.



Table of Contents

Page

1.	Introd	luction		1
2.	Site D	Descriptio	on and Regional Geology	1
3.	Hydro	geology	·	4
4.	Site H	listory		4
	4.1	Extent	of Site History Review	4
	4.2	Historic	al Title Search	4
	4.3	Review	of Historical Aerial Photos	6
	4.4	NSW E	PA Search	7
	4.5	Council	Records Search	8
5.	Previe	ous DP I	nvestigations	8
6.	Poter	tial Con	tamination	8
7.	Prelin	ninary C	onceptual Site Model	9
8.	Field	Work Me	ethods	11
	8.1	Data Q	uality Indicators (DQOs)	12
	8.2	Quality	Assurance/Quality Control	14
		8.2.1	Field QA/QC	
		8.2.2	Laboratory QA/QC	
9.			esults	
	9.1		hnical Conditions	
	9.2		ninant Observations	
10.	Site A		ent Criteria	
	10.1		ction	
	10.2		Investigation and Screening Levels	
		•	cal Investigation Levels	
		-	cal Screening Levels	
	10.5	0	ement Limits	
			os In Soil	
			Classification	
11.		,	esting	
	11.1		nination Status	
	11.2	Prelimir	nary Waste Classification	26



12.	References	.27
13.	Limitations	.28

Appendix A:	About This Report
	Sampling Methods
	Soil Descriptions
	Rock Descriptions
	Symbols and Abbreviations
Appendix B:	Site History Information
Appendix C:	Borehole Logs – Bores 1 to 4
Appendix D:	Laboratory Report Sheets
	Chain of Custody – field sheets
	Chain of Custody – dispatch sheets
	Quality Assurance / Quality Control for Soil Sampling
Appendix E:	Drawing 1 – Test Location Plan



Report on Preliminary Site Investigation (Contamination) Proposed Unit Development 3 Ellis Street, Chatswood

1. Introduction

This report presents the results of a preliminary site investigation (contamination) undertaken for a proposed unit development at 3 Ellis Street, Chatswood. The investigation was commissioned in an order to proceed dated 9 November 2017 by Wesley Chong of MPG AU Pty Ltd and was undertaken with reference to Douglas Partners' Pty Ltd (DP) proposal NCL170668 dated 9 November 2017.

It is understood that the development of the site will include the demolition of the existing structures at the site followed by the construction of a multi-storey unit development with possibly up to two levels of basement for car parking.

The aim of the investigation was to assess possible past and present contamination activities, assess the current site condition and provide preliminary waste classification of the material which is likely to be removed from the site during construction:

The investigation included a review of previous investigation in the vicinity of the site, a brief site history review, followed by the drilling of four boreholes and laboratory testing of selected samples. The details of the field work are presented in this report, together with comments and recommendations on the items listed above.

The assessment has been undertaken with reference to the National Environment Protection (Assessment of Site Contamination) Measure 1999 amended 2013 (NEPC 2013) [Ref 1] and SEPP55 (Ref 5). Assessment of material which may be removed from site has been undertaken with reference to NSW EPA "Waste Classification Guidelines, Part 1: Classifying Waste" (Ref 3) and NSW EPA, Resource Recovery Order "The Excavated Natural Material Order 2014" (Ref 4).

DP has undertaken a concurrent geotechnical investigation at the site, the details of which are contained within Ref 2.

2. Site Description and Regional Geology

The site is located at 3 Ellis Street, Chatswood and is identified as Lots 21 and 22 in DP 3559. It is rectangular in shape with an approximate area of 816 m². It has an approximately 25 m southern frontage to Ellis Street. The site has a slight fall from north-west to south-east between RL 97.4 and RL 94.8 relative to Australian Height datum (AHD).

The site is currently occupied by a three storey residential unit development with undercroft carparking (refer Figure 1).





Figure 1: View of existing development on site from Ellis Street (looking north)



Figure 2: View looking to the south from eastern side of building

The building is surrounded by a combination of concrete pavements and grassed areas (refer Figure 2 to Figure 4).

Surface soils were observed to comprise sandy silt. Minor anthropogenics, such as brick fragments were observed near the edges of the existing concrete pavements.







Figure 3: View along eastern boundary (looking north)



Figure 4: View of area at the back of the site (looking east)

Reference to the Sydney 1:100 000 Geological Sheet indicates that the site is underlain by Ashfield Shale of Triassic age. The field work for this investigation confirmed the presence of siltstone which included sandy laminae consistent with rocks of the Ashfield shale.



3. Hydrogeology

The regional groundwater flow direction is believed to be to the east towards Middle Harbour. It should be noted that groundwater levels are affected by climatic conditions and soil permeability and will therefore vary with time.

An on-line records search of groundwater wells registered with the NSW Office of Water indicated that the nearest registered groundwater wells are located approximately 200 m to the east of the site (Bore GW107757 and GW029731). Review of the work summary for these bores indicated the following:

- GW107757 Drilled to 25.6 m depth and registered for recreation (groundwater) in 2005, with water bearing zones from 16.80 m to 17.50 m and a yield of 0.6 L/s. A second water bearing zone was recorded from 28.7 m to 29 m which had a yield of 0.3 L/s. Standing water was recorded at 25.6 m depth;
- GW029731 Drilled to 162.6 m depth and registered for recreation (groundwater) in 1967. No water bearing zone details were recorded.

4. Site History

4.1 Extent of Site History Review

The brief site history review comprised the following:

- Search for historical title deeds;
- Review of historical aerial photos;
- Review of Section 149 certificates; and
- Searches with the NSW Environmental Protection Authority (EPA).

Details are presented in Sections 4.2 to 0.

4.2 Historical Title Search

A historic title deeds search was carried out by Scott Ashwood Pty Ltd, the results of which are provided in Appendix B and summarised in Table 1 below. The results of the search indicated that different parts of the site have a different ownership history (refer Figure 5).







Figure 5: Key to historic title search

Table 1:	Historic	Title	Search	Results
----------	----------	-------	--------	---------

Lot / DP	Date of Acquisition and term held	Registered Proprietor(s) & Occupations where available
	12.09.1903 (1903 to 1920)	Thomas Frederick Moss (Salesman)
	17.02.1920 (1920 to 1924)	Dora Marion Winifred Hill (Spinster)
Green shaded area	08.09.1924 (1924 to 1949)	Joseph Graham (Master Carrier)
	04.07.1949 (1949 to 1966)	Emanuel Casimatis (Restaurant Proprietor)
	19.09.1966 (1966 to 1967)	Plymouth Pty. Limited
	14.03.1904 (1904 to 1918)	William Letham (Builder)
	20.03.1918 (1918 to 1924)	Dora Marion Winifred Hill (Spinster)
Yellow shaded area	08.09.1924 (1924 to 1949)	Joseph Graham (Master Carrier)
	04.07.1949 (1949 to 1966)	Emanuel Casimatis (Restaurant Proprietor)
	19.09.1966 (1966 to 1967)	Plymouth Pty. Limited
	02.05.1967	Registration of Strata Plan No. 2715
Whole Site	02.05.1967 (1967 to Date)	Search Continued as regards the Common Property areas # The Proprietors – Strata Plan No. 2715 Now # The Owners – Strata Plan No. 2715

Notes to Table 1:

Denotes current property owner

No easements were noted that affect the site.



4.3 Review of Historical Aerial Photos

The historical aerial photos reviewed for the assessment are presented in Table 2 together with the main observations.

Year	Scale (Colour)	Main Observations
1930	unknown (B & W)	Poor quality image, however, a residential style building appears to be visible on the site (refer Figure 6) Surrounding land is also covered with residential development. The railway is visible to the east with playing fields further to the east.
1961	1:13,000 (B & W)	Similar to 1930 aerial photo with some minor changes to the surrounding residential developments.
1975	1:16,000 (B & W)	The residence visible in the 1930 photo appears to have been replaced with a larger structure. A number of the residences around the site have been demolished and replaced with multi-storey developments. These structures (to the north and west of the site) appear to be the same as the present day.
2002 Google Earth	Not to scale (Colour)	Similar to the 1975 photo.
2005 Google Earth	Not to scale (Colour)	Similar to the 2002 photo.
2007 Google Earth	Not to scale (Colour)	Similar to 2005 aerial photo. The structures to the east have been demolished.
2009 Google Earth	Not to scale (Colour)	Similar to 2007 aerial photo. A new structure has been partially constructed on the property to the east.
2013 Google Earth	Not to scale (Colour)	Similar to 2009 aerial photo. The structure to the east has been completed.
May 2017 Google Earth	Not to scale (Colour)	Similar to the 2013 photo.

 Table 2: Historical Aerial Photo Review

It is noted that data obtained from aerial photos was limited due to the relatively small scale and poor resolutions.








Figure 6: Aerial image from the 1930

The results of the historical aerial photo review have identified the following potential contamination considerations:

- Possible importation of filling for site regrading during various residential development at the site;
- Demolition of structures; and
- Proximity to railway.

4.4 NSW EPA Search

A review of the NSW EPA public registers indicated the following:

- The site is not on the NSW EPA Contaminated Land Management Register;
- The site is not on the list of contaminated sites notified to NSW EPA;
- The site was not listed on the NSW Cattle Dip Site Locator register; and
- Neither the site nor any nearby sites are on the Protection of the Environment Operations Act list for licences, notices etc.



4.5 Council Records Search

Review of Section 149 Planning Certificates (2 and 5) for the site indicated the following:

- The lot is currently zoned R4 High Density Residential under the Willoughby Local Environmental Plan 2012;
- The lots are not within a proclaimed mine subsidence district; and
- The lots are not affect by land reserved for acquisition.

A copy of the Section 149 planning certificates are provided in Appendix B.

5. **Previous DP Investigations**

DP has undertaken a previous investigation at 1 Ellis Street, Chatswood, located adjacent and to the east of the subject site. That investigation included the drilling of four bores to depths ranging from 8.9 m to 11.9 m. Subsurface conditions within the bores included sandy clay filling to less than 1m overlying stiff to very stiff clay, which continued to depths ranging from 5.5 m to 8.5 m. Extremely low to very low strength siltstone, with some bands of low and medium strength were encountered below the clay.

Groundwater was monitored in a well installed at the site and measured groundwater at depths ranging from 2.7 m to 3.1 m.

Relevant information from this previous report has been considered in preparation of the present investigation report.

6. Potential Contamination

On the basis of the desktop review, available site history information, observations made during the site inspection and conditions encountered in the bores, the sources of potential contamination for the site appear to be limited to the following:

- Possible localised importation of filling to the site associated with the construction of pavements and minor earthworks associated with the existing development. Imported filling may contain a range of contaminants included TRH, BTEX, PAH, OCP, OPP, PCB and asbestos depending on the source;
- Possible application of herbicides during weed control, particularly along the fence lines. Potential contaminants would include Herbicides, metals, TRH, Grease and Oil; and
- Former site demolition activities that may have resulted in soil impacts from hazardous building materials.



7. Preliminary Conceptual Site Model

A preliminary Conceptual Site Model (CSM) has been prepared for the investigation area with reference to the National Environment Protection (Assessment of Site Contamination) Measure 1999 amended 2013 (NEPC 2013) Schedule B2 (Ref 1). The CSM identifies potential contaminant sources and contaminants of concern, contaminant release mechanisms, exposure pathways and potential receptors. It should be noted that this preliminary conceptual site model will need to be revised following subsurface investigation. The preliminary CSM is presented in Table 2 below.



Table 2: Preliminary Conceptual Site Model

Known and	Potential For	Primary	Secondary	Contaminants of		Exposure	Potential Receptors	
Potential Primary Sources	Contamination and Area Affected	Release Mechanism	Release Mechanism	Impacted Media	Concern	Pathway	Current	Future
Possible importation of filling for construction of pavements and minor earthworks associated with existing development	Very Low	Placement of filling on site	Long-term leaching of contaminants via runoff, rain water infiltration / percolation	Soil, groundwater, surface water	TRH, PAH, BTEX, PCB, OCP, OPP, Metals, Asbestos			
Herbicides used during weed control	Low	Spills and leaks from use or storage	Long-term leaching of contaminants via runoff, rain water infiltration / percolation	Soil, groundwater, surface water	Herbicides metals, hydrocarbons	Dermal contact, inhalation (dust), ingestion	Site workers consultants trespassers, vegetation, surface water	Earthworks employees, remediation contractors, visitors and inmates, vegetation, trespasser
Demolition of previous buildings	Low to Moderate	Poor demolition practices	Repair / Maintenances of buildings and/or demountable buildings	Soil	Asbestos, Pb, PCB, OCP/OPP			

Notes to Table 2:

Heavy metals = Arsenic, Cadmium, Chromium, Copper, Lead, Mercury, Nickel and Zinc

TPH = Total Petroleum Hydrocarbons, BTEX = Benzene, Toluene, Ethyl Benzene and Xylene

PAH = Polyaromatic Hydrocarbons, PCB = Polychlorinated Biphenyls

OCP = Organochlorine Pesticides, OPP = Organophophorus Pesticides



8. Field Work Methods

The field work comprised the drilling of four boreholes (Bores 1 to 4) within accessible locations to assess general site conditions using a combination of track mounted rig and hand tools, as summarised in Table 3 below.

Table 3: Summary of Field Wo

Bore	Drilling Method	Depth of Investigation (m)
1	75 mm diameter hand auger	1.5
2	Track mounted rig fitted with solid flight augers. NMLC coring of bedrock	2.45
3	Track mounted rig fitted with solid flight augers. NMLC coring of bedrock	19.0
4	75 mm diameter hand auger	17.3

Bores 3 and 4 were initially drilled with 110 mm spiral flight augers, then rotary drilled to rock and thereafter by NMLC (50 mm diameter) diamond coring techniques, for geotechnical investigation purposes.

Standard penetration tests (SPTs) were carried out within soils or weathered rock at from 1.0 m depths at 1.5 m intervals. Soil samples were retrieved from the cuttings returned by the auger blade and used for identification and laboratory testing purposes.

A standpipe was installed in Bore 4 to allow water level measurements following drilling.

The approximate locations of the boreholes are shown in Drawing 1. The surface level of the bores were levelled with reference to a temporary benchmark located on the south-western corner of the building (assigned RL 100).

Samples were collected and selected for environmental laboratory analysis based on material type, and visual or olfactory evidence of possible contamination for preliminary waste classification purposes.

The general sampling procedure comprised:

- Decontamination of all sampling equipment (where used) using a 3% solution of phosphate free detergent (Decon 90) and tap water prior to collecting each sample;
- The use of new disposable gloves for each sampling event;
- Transfer of samples into laboratory-prepared jars and capping immediately;
- Collection of replicate samples for Quality Assurance / Quality Control (QA / QC) purposes;
- Collection of replicate soil samples in zip-lock plastic bags at each depth for Photo-ionisation Detector (PID) screening;



- Labelling of sample containers with individual and unique identification, including project number, sample location and sample depth;
- Placement of the sample jars and replicate sample bags into a cooled, insulated and sealed container with ice for transport to the laboratory; and
- Use of chain of custody (C-O-C) documentation ensuring that sample tracking and custody could be cross-checked at any point in the transfer of samples from the field to the laboratory. Copies of the completed forms are provided in Appendix D.

Replicate samples collected in zip-lock bags were screened for the presence of volatile organic compounds (VOCs) using a calibrated MiniRAE Lite PID, with a 10.6 eV lamp, calibrated to 100 ppm Isobutylene.

Following completion of drilling, all bores were reinstated using excavated spoil, which was compacted using the excavation equipment and manual tamping.

8.1 Data Quality Indicators (DQOs)

The scope of the PSI was devised generally in accordance with the seven step data quality objective (DQO) process, as documented in Appendix D, Schedule B2, National Environmental Protection Council (NEPC) National Environmental Protection (Assessment of Site Contamination) Measure 2013 (NEPC 2013). The DQO process is outlined in Table 4



Table 4: Data Quality Objectives

DQO	Achievement Evaluation Procedure
Step 1 – State the problem	Possible presence, extent and level of contamination
Step 2 – Identify the decision	Assess whether the site is suitable for the intended land use from a contamination perspective Refer Section 10 for adopted site assessment criteria
	Site history review
Step 3 - Identify the inputs to the	Selection of appropriate contaminants of concern
decision	Field and laboratory QA/QC data to assess the suitability of the environmental data for the assessment
Step 4 – Define the Boundary of the Assessment	As defined in Section 2 and shown on Drawing 1.
Step 5 – Develop of decision rule	Selected soil samples were analysed for the contaminants of concern as outlined in Section 7.
	The field and laboratory data was assessed as reliable by reference to the Data Quality Indicators (DQI) as outlined in Step 7.
Step 6 – Specify the acceptance	The site assessment criteria was developed through reference to NEPC 1999 (amended 2013).
criteria	The acceptance limits for laboratory QA/QC parameters were based on the laboratory reported acceptance limits and those stated in NEPC 1999.
	Design was optimised by the development of a plan for sample collection, handling and analysis, including undertaking quality assurance and quality control measures to allow assessment of the suitability of the data collected.
	Measurement to assess the project DQOs using data quality indicators (DQIs) as follows:
Step 7 – Optimise the design for obtaining data	Completeness – completion of field and laboratory chain of custody documentation, use of experienced field staff, compliance with holding times and documentation correct
	Comparability – consistent sampling procedures, use of NATA certified laboratory and experienced field staff
	Representativeness – appropriate media sampled
	Precision - Analysis of field and laboratory replicates and achievement of acceptable RPDs, acceptable levels for laboratory QC criteria
	Accuracy – Analysis of field duplicates, matrix spikes and surrogate spikes



8.2 Quality Assurance/Quality Control

8.2.1 Field QA/QC

Quality assurance (QA) and quality control (QC) procedures were adopted throughout the field sampling programme and comprised the following:

- Analysis of one field replicate samples;
- Following standard operating procedures;
- Storage of samples under secure, temperature controlled conditions; and
- Use of chain of custody documentation for the handling, transport and delivery of samples to the selected laboratory.

8.2.2 Laboratory QA/QC

The NATA accredited chemical laboratories undertook in-house QA/QC procedures involving the routine testing of:

- Reagent blanks;
- Spike recovery analysis;
- Laboratory duplicate analysis;
- Analysis of control standards;
- Calibration standards and blanks; and
- Statistical analysis of QC data.

9. Field Work Results

9.1 Geotechnical Conditions

The results of the subsurface investigation are shown in the borehole report sheets in Appendix C, together with notes defining classification methods and descriptive terms. The results of the DCP tests are presented graphically on the logs and are summarised on the attached dynamic penetrometer test result sheet.



The boreholes encountered relatively uniform conditions over the site. The general subsurface profile is summarised as follows:

Unit 1 (Filling)	Generally grey or brown sandy silt, sand or clay filling;
Unit 2 (residual Clay)	Generally very stiff to hard, orange brown clay;
Unit 3.1 (upper Siltstone)	Generally extremely low to low strength, grey siltstone with some low strength bands.
Unit 3.2 (lower Siltstone)	Generally medium strength, fresh stained to fresh, dark grey siltstone
Unit 3.3 (Sandstone)	High strength, slightly weathered to fresh, dark grey or pale grey sandstone

Similar conditions were encountered during the previous adjacent investigation at 1 Ellis Street, which encountered extremely low to very low strength siltstone from depths ranging from 5.5 m to 8.5 m with bands of low and medium strength.

Table 5 provides a summary of subsurface conditions encountered in the bores.

Depth of	Depth of	Depth to Base of Each Unit (m)										
Bore	Investigation ⁽¹⁾ (m)	Unit 1 (Filling)	Unit 2 (residual Clay)	Unit 3.1 (upper Siltstone)	Unit 3.2 (lower Siltstone)	Unit 3.3 (Sandstone)						
1	1.5	0.6	>1.5	NE	NE	NE						
2	2.45	0.6	>2.45	45 NE NE		NE						
3	19.0	0.5	3.0	13.27	18.42	>19.0						
4	17.3	0.7	3.1	11.4	>17.3	NE						
	· · · · · · · · · · · · · · · · · · ·	Previous	Investigation a	t 1 Ellis Street								
Bore 4	11.8	0.2	8.5	>11.8	NE	NE						
Bore 5	8.9	0.5	5.5	>8.9	NE	NE						

Table 5: Summary of Subsurface Conditions

Notes to Table 5: NE – Not encountered

⁽¹⁾ below existing ground level

A summary of the groundwater observations are presented in Table 6.



Table 6: Summary of Groundwater Observations

Bore	Groundwater Observation	Groundwater Level (m AHD)				
Bore	Groundwater Observation	During Drilling	12/12/17			
1	No free groundwater observed at whilst augering	-	-			
2	No free groundwater observed at whilst augering	-	-			
3	No free groundwater observed whilst augering, further observations precluded by introduction of drilling fluid from 2.95 m depth	-	-			
4	No free groundwater observed whilst augering, further observations precluded by introduction of drilling fluid from 3.1 m depth	91.4	92.25			
	Previous Investigation in 2005 at 1 Ellis	s Street, Chatswoo	d			
Bore 5	No free groundwater observed whilst augering, further observations precluded by introduction of drilling fluid		2.7 – 3.1 m depth in er in August 2005			

Notes to Table 6:

⁽¹⁾ Surface levels and consequently water levels based on surface levels for bores interpolated from temporary bench mark

- Not encountered

It should be noted that groundwater levels are affected by factors such as climatic conditions and soil permeability and will therefore vary with time.

9.2 Contaminant Observations

Observations of potential contamination during field work for the current assessment are summarised below in Table 7.



Potential Contaminant Observation	Test Bore / Depth Range					
	Bore 2 (charcoal) from 0.4 m to 0.6 m depth					
Coal/charcoal	Bore 3 (charcoal) from 0.4 m to 0.5 m depth					
	Bore 4 (charcoal) from 0.45 to 0.7 m depth					
	Bore 1 (concrete pieces) to 0.15 m					
Brick, concrete and tile	Bore 2 (brick, plaster) to 0.4 m depth					
fragments	Bore 3 (brick, concrete) to 0.4 m depth					
	Bore 4 (brick and concrete fragments, steel) from 0.1 m to 0.45 m depth					

Table 7: Potential Contaminant Observations during Field Work

The results of PID screening on soil samples are shown on the logs in Appendix C. PID screening suggested the absence of gross volatile hydrocarbon impact (i.e. <1 ppm) in the samples screened.

Although asbestos containing materials (ACM) were not observed within the bores, building demolition materials (i.e. brick, concrete or tile fragments) were observed within the upper filling which are indicative of the possible presence of hazardous building materials (HBM), including asbestos.

There was no visual or olfactory evidence (i.e. staining or odours) to suggest the presence of gross contamination within the soils investigated.

10. Site Assessment Criteria

10.1 Introduction

At this stage, it is understood that the proposed development at the site includes the construction of a multi-storey residential unit development. Excavation to possibly 3 m or 6 m depth will be required. The excavated material is likely to be removed from the site and disposed of to a licensed landfill or reused for beneficial off-site use.

The preliminary assessment and characterisation of the material on the site and the results of laboratory testing have been compared to the following guidelines:

- National Environmental Protection Council (NEPC), "National Environmental Protection (Assessment of Site Contamination) Measures" (NEPM), 1999 (amended 2013) [Ref 1];
- NSW EPA, 'Waste Classification Guidelines, Part 1: Classifying Waste', November 2014 [Ref 3];
- NSW EPA, Resource Recovery Order under Part 9, Clause 93 of the Protection of the Environment Operations (Waste) Regulation 2014 "The Excavated Natural Material Order 2014" [Ref 3].

For comparison to the NEPM guidelines, the investigation and screening levels applied in the current investigation comprise levels adopted for a generic residential land use scenario.



10.2 Health Investigation and Screening Levels

The generic health investigation levels (HIL) and health screening levels (HSL) are considered to be appropriate for the assessment of contamination at the site. The adopted soil HIL and HSL for the potential contaminants of concern are presented in Table 8.

Contaminants		HIL- A	HIL-B	HSL- AB ⁴
	Arsenic	100	500	NC
	Cadmium	20	150	NC
	Chromium (VI)	100	500	NC
	Copper	6000	500	NC
Metals	Lead	300	1200	NC
Metals	Manganese	3800	14000	NC
	Mercury (inorganic)	40	120	NC
	Nickel	400	1200	NC
	Zinc	7400	NC	NC
	Iron	NC	NC	NC
	Copper 600 Lead 300 Manganese 380 Mercury (inorganic) 44 Nickel 400 Zinc 744 Iron Ni Benzo(a)pyrene TEQ ¹ 33 Naphthalene Ni Total PAH 300 C6 - C10 (less BTEX) [F1] Ni >C10-C16 (less Naphthalene) [F2] Ni >C10-C16 (less Naphthalene) [F2] Ni >C34-C40 [F4] Ni Benzene Ni Toluene Ni Toluene Ni Aldrin + Dieldrin 600	3	4	NC
PAH		NC	NC	3
	Total PAH	300	400	NC
	C6 – C10 (less BTEX) [F1]	NC	NC	45
трц	>C10-C16 (less Naphthalene) [F2]	NC	NC	110
IKN	>C16-C34 [F3]	NC	NC	NC
	>C34-C40 [F4]	NC	NC	NC
				0.5
DTEV	Toluene	NC	NC	160
DIEA	Arsenic 100 500 Cadmium 20 150 Chromium (VI) 100 500 Copper 6000 500 Lead 300 1200 Manganese 3800 14000 Mercury (inorganic) 40 120 Nickel 400 1200 Zinc 7400 NC Iron NC NC Benzo(a)pyrene TEQ ¹ 3 4 Naphthalene NC NC Total PAH 300 400 >C10-C16 (less BTEX) [F1] NC NC >C10-C16 (less Naphthalene) [F2] NC NC >C10-C16 (less Naphthalene) [F2] NC NC >C16-C34 [F3] NC NC >C34-C40 [F4] NC NC Benzene NC NC Toluene NC NC Toluene NC NC Ethylbenzene NC NC Xylenes NC	NC	55	
	Xylenes	NC	500 N 150 N 500 N 500 N 500 N 500 N 1200 N 14000 N 120 N NC N NC N NC 3 400 N NC 11 NC 10 NC 10 10 N 20 <t< td=""><td>40</td></t<>	40
	Aldrin + Dieldrin	6	10	NC
	Chlordane	100 5 20 1 100 5 6000 5 300 12 3800 14 40 1 400 12 7400 N NC N 300 4 NC N 10 2 6 - 10 - 300 5 160 3	90	NC
	DDT+DDE+DDD	240	600	NC
OCB	Endosulfan	100 500 20 150 100 500 6000 500 300 1200 3800 14000 40 120 400 1200 7400 NC NC NC 300 400 NC NC 300 400 NC NC 300 400 NC NC 300 400 NC NC NC NC	400	NC
UCF	Endrin	10	20	NC
	Arsenic 100 Cadmium 20 Chromium (VI) 100 Copper 6000 Lead 300 Manganese 3800 Mercury (inorganic) 40 Nickel 400 Zinc 7400 Iron NC Benzo(a)pyrene TEQ ¹ 3 Naphthalene NC Total PAH 300 C6 - C10 (less BTEX) [F1] NC >C10-C16 (less Naphthalene) [F2] NC >C10-C16 (less Naphthalene) [F2] NC >C16-C34 [F3] NC >C16-C34 [F3] NC >C34-C40 [F4] NC Benzene NC Xylenes NC Xylenes NC Aldrin + Dieldrin 6 Chlordane 50 DDT+DDE+DDD 240 Endosulfan 270 Endrin 10 Heptachlor 6 HCB 10 Methoxychlor	6	10	NC
			15	NC
			500	NC
OPP		160	340	NC
	PCB ²	1		NC

 Table 8: HIL and HSL in mg/kg Unless Otherwise Indicated

Notes to Table 8:

- 1 Sum of carcinogenic PAH
- 2 Non dioxin-like PCBs only.
- 3 The soil saturation concentration (Csat) is defined as the soil concentration at which the porewater phase cannot dissolve any more of an individual chemical. The soil vapour that is in equilibrium with the porewater will be at its maximum. If the derived soil HSL exceeds Csat, a soil vapour source concentration for a petroleum mixture could not exceed a level that would results in the maximum allowable vapour risk for the given scenario. For these scenarios, no HSL is presented for these chemicals and the HSL is shown as 'not limiting' or 'NL'.

4 The HSL have been calculated for a potential vapour intrusion pathway, a conservative sand soil (based on nature of filling) and an assumed depth to contamination of 0 m to <1.

NC – No Criteria.



As shown in Table 8 the adopted HSLs are predicated on a potential vapour intrusion pathway. Although possible direct contact pathways are present at the site, and construction worker receptors, the corresponding HSLs are significantly higher than those for the vapour intrusion pathway and are therefore not drivers for further assessment and/or remediation. As such the direct contact and intrusive maintenance worker HSLs have not been listed.

10.3 Ecological Investigation Levels

EIL and Added Contaminant Limits (ACLs), where appropriate, have been derived in NEPC (2013) for only a short list of contaminants comprising As, Cu, Cr (III), DDT, naphthalene, Ni, Pb and Zn. The adopted EIL, derived using the *Interactive (Excel) Calculation Spreadsheet* (Standing Council on Environment and Water (SCEW) website (<u>http://www.scew.gov.au/node/941</u>)) are shown in the following Table 9.

4	nalyte	EIL (Residential / Open Space)	Comments
Metals	Analyte Open Space)		
	Copper	80	Adopted parameters
	Nickel	15	pH = 5
		330	CEC = 3 cmol _c /kg]; assumed clay content [5%]
	Lead	1100	Organic content 1%
	Lead 1100	"Aged" (>2 years) source of contamination	
PAH			High traffic volumes in NSW
OCP	DDT	180	

Table 9: EIL in mg/kg

10.4 Ecological Screening Levels

ESL are used to assess the risk of selected petroleum hydrocarbon compounds, BTEX and benzo(a)pyrene to terrestrial ecosystems. The adopted ESL are shown in the following Table 10.



	Analyte	Comments	
TRH	C6 – C10 (less BTEX) [F1]	180*	All ESLs are low reliability apart
	>C10-C16 (less Naphthalene) [F2]	120*	from those marked with * which are moderate reliability
	>C16-C34 [F3]	300	
	>C34-C40 [F4]	2800	
BTEX	Benzene	50	
	Toluene	85	
	Ethylbenzene	70	
	Xylenes	105	
PAH	Benzo(a)pyrene	0.7	

Notes to Table 10:

1. The ESL have been calculated for a coarse soil based on a conservative sand soil and Urban residential.

NC – No Criteria

10.5 Management Limits

In addition to appropriate consideration and application of the HSL and ESL, there are additional considerations which reflect the nature and properties of petroleum hydrocarbons, including:

- Formation of observable light non-aqueous phase liquids (LNAPL);
- Fire and explosion hazards;
- Effects on buried infrastructure e.g. penetration of, or damage to, in-ground services.

The adopted management limits from Schedule B1 of NEPC (2013) are shown in the following Table 11.

	падетнени спина пі під/ку		
	Analyte	Management Limit	
TRH	$C_6 - C_{10} (F1)^{\#}$	700	The management limits have
	>C ₁₀ -C ₁₆ (F2) [#]	1000	 been calculated for a conservative coarse sand
	>C ₁₆ -C ₃₄ (F3)	2500	based on the nature of the
	>C ₃₄ -C ₄₀ (F4)	10000	filling and residential land use

Table 11: Management Limits in mg/kg

Notes to Table 11:

Separate management limits for BTEX and naphthalene are not available hence these have not been subtracted from the relevant fractions to obtain F1 and F2



10.6 Asbestos In Soil

Asbestos only poses a risk to human health when asbestos fibres are made airborne and inhaled. If asbestos is bound in a matrix such as cement or resin, it is not readily made airborne except through substantial physical damage. Bonded ACM in sound condition represents a low human health risk, whilst both Fibrous Asbestos (FA) and Asbestos Fines (AF) materials have the potential to generate, or be associated with, free asbestos fibres. Consequently, FA and AF must be carefully managed to prevent the release of asbestos fibres into the air.

A detailed asbestos assessment was not undertaken as part of these works. Therefore the presence or absence of asbestos at a limit of reporting of 0.1 g/kg has been adopted for this assessment as an initial screen.

10.7 Waste Classification

The results of chemical testing were also compared against NSW EPA Waste Classification Guidelines (2014) (Ref 3) for a preliminary assessment of possible off-site disposal options to a licenced facility.

For potential beneficial reuse, the results of chemical testing were also compared against the NSW EPA ENM RRO criteria (Ref 4).

For assessment of the natural soils for Virgin Excavation Natural Material (VENM) the NSW Environment Protection Authority (EPA) currently, has not issued any official threshold criteria. In absence of such criteria, the results were compared against the ENM RRO (Ref 4).

11. Laboratory Testing

Laboratory testing for preliminary waste classification purposes was undertaken by Envirolab Services, a National Association of Testing Authorities, Australia (NATA) registered laboratory. Analytical Methods used are shown on the laboratory sheets in Appendix D.

A total of 10 samples (including 1 duplicate) were selected for analysis for the following potential contaminants:

- Metals (Arsenic, Cadmium, Chromium, Copper, Lead, Mercury, Nickel, Zinc, Manganese, Iron);
- Total Recoverable Hydrocarbons (TRH), Benzene, Toluene, Ethylbenzene, Xylene (BTEX);
- Polycyclic Aromatic Hydrocarbons (PAH);
- Polychlorinated Biphenyls (PCBs);
- Organochlorine (OCP) and Organophosphate (OPP) Pesticides; and
- Asbestos.





The detailed results of chemical analysis on the tested samples are presented in the laboratory report sheets in Appendix D, and are summarised in Table 12 to Table 14 below. Based on a review of the report QC results, it is considered that the laboratory test data obtained are reliable and useable for this assessment.



Table 12: Laboratory Results for Metals in Soil

	Fill or		Cd	Cr	Cu	Fe	Pb			Ni		
Bore	Natural (F/N)	As					Total (mg/kg)	TCLP (mg/L)	Hg		Zn	Mn
BH1/0.2	F	<4	<0.4	6	5	6800	20	NT	<0.1	3	51	120
BH1/0.45	F	4	<0.4	28	<1	37000	19	NT	<0.1	3	6	26
BH2/0.1	F	7	<0.4	34	18	39000	100	NT	<0.1	6	81	87
BH2/0.5	F	13	<0.4	65	<1	79000	20	NT	<0.1	2	2	6
BH2/0.7	N	10	<0.4	58	<1	73000	24	NT	<0.1	2	4	6
BH3/0.05	F	6	<0.4	22	20	27000	<u>160</u>	0.04	0.2	6	100	150
BH3/0.8	N	7	<0.4	47	<1	60000	20	NT	<0.1	4	5	8
BH4/0.3	F	8	<0.4	35	8	53000	88	NT	<0.1	4	83	130
D3 (4/0.3)	F	9	<0.4	28	14	40000	97	NT	<0.1	5	87	210
BH4/0.5	F	8	<0.4	38	<1	60000	26	NT	<0.1	3	12	19
Laboratory PQL		4	0.4	1	1		1	0.03	0.1	1	1	1
Average Concentration (filling)		7	<0.4	32	7	43110	61	-	0.1	4	48	77
Average Concentration (natural)		9	<0.4	52	<1	66500	22	NT	<0.1	3	5	7
Maximum Concentration (filling)		13	<0.4	65	20	NC	160	NC	0	6	100	NC
Maximum Concentration (natural)		10	<0.4	58	<1	73000	24	NC	<0.1	3	5	8
General Solid Waste (CT1/SCC1*)		100	20	100	NC	NC	100 /1500*	5	4	40	NC	NC
Restricted Solid Waste (CT2/SCC2*)		400	80	400	NC	NC	400 /6000*	20	16	160	NC	NC
ENM Order (2014) – Absolute Maximum Concentration		<u>40</u>	<u>1</u>	<u>150</u>	200	<u>NC</u>	<u>100</u>	NC	NC	<u>60</u>	<u>300</u>	<u>NC</u>
ENM Order (2014) – Maximum Average Concentration		20	0.5	75	100	NC	50	NC	NC	30	150	NC
NEPM 2013 HILs Res A soil		100	20	100	6000	NC	300	NC	40	400	7400	3800
NEPM 2013 EILs Res/Open Space Aged		100	NC	330	80	NC	1100	NC	NC	15	210	NC

Notes to Table 12:

All results in mg/kg on a dry weight basis, except TCLP which is in mg/L

CT - Concentration Threshold * SSC1 Criterion when used with TCLP testing

NA - Not Applicable NC - No Criteria

NT - Not Tested PID - Photoionisation Detector

PQL - Practical Quantitation Limits



Table 13: Laboratory Results for TRH, BTEX in Soil

		TRH										BTEX			
Bore	PID (ppm)	Fill or Natural (F/N)	C ₆ - C ₉	C ₁₀ - C ₁₄	C ₁₅ - C ₂₈	C ₂₉ - C ₃₆	F1 (C ₆ – C ₁₀)	F2 (>C ₁₀ - C ₁₆)	F3 (>C ₁₆ - C ₃₄)	F4 (>C ₃₄ - C ₄₀)	Napthalene	Benzene	Toluene	Ethyl Benzene	Xylene
BH1/0.2	<1	F	<25	<50	<100	<100	<25	<50	<100	<100	<0.1	<0.2	<0.5	<1	<3
BH1/0.45	<1	F	<25	<50	<100	<100	<25	<50	<100	<100	<0.1	<0.2	<0.5	<1	<3
BH2/0.1	<1	F	<25	<50	<100	<100	<25	<50	<100	<100	<0.1	<0.2	<0.5	<1	<3
BH2/0.5	<1	F	<25	<50	<100	<100	<25	<50	<100	<100	<0.1	<0.2	<0.5	<1	<3
BH2/0.7	<1	N	<25	<50	<100	<100	<25	<50	<100	<100	<0.1	<0.2	<0.5	<1	<3
BH3/0.05	<1	F	<25	<50	<100	<100	<25	<50	<100	<100	<0.1	<0.2	<0.5	<1	<3
BH3/0.8	<1	N	<25	<50	<100	<100	<25	<50	<100	<100	<0.1	<0.2	<0.5	<1	<3
BH4/0.3	<1	F	<25	<50	<100	<100	<25	<50	<100	<100	<0.1	<0.2	<0.5	<1	<3
D3 (4/0.3)	<1	F	<25	<50	<100	<100	<25	<50	<100	<100	<0.1	<0.2	<0.5	<1	<3
BH4/0.5	<1	F	<25	<50	<100	<100	<25	<50	<100	<100	<0.1	<0.2	<0.5	<1	<3
Lal	poratory PQL	1	25	50	100	100	25	50	100	100	0.1	0.2	0.5	1	3
Average Concentrat	tion (fill and natura	al)	<25		<50		<25	<50	<100	<100	<0.1	<100	<100	<0.2	<0.5
Maximum Concentr	ation (fill and natu	ral)	<25		<50		<25	<50	<100	<100	<0.1	<100	<100	<0.2	<0.5
General Solid Waste	e (CT1)		650	1	0000 tota	al	NC	NC	NC	NC	NC	10	288	600	80
Restricted Solid Wa	ste (CT2)		2600	4	40000 tota	al	NC	NC	NC	NC	NC	40	1152	2400	200
ENM RRO 2014 – At	os Max		NC		<u>500</u>		NC	NC	NC	NC	NC	<u>0.5</u>	<u>65</u>	<u>25</u>	NC
ENM RRO 2014 – M	ax Ave		NC		250		NC	NC	NC	NC	NC	NC	NC	NC	NC
NEPM 2013 ESLs Re	esidential, Coarse S	Soil	NC		NC		180	120	300	2800	NC	50	85	70	105
NEPM HSL A/B – Lo	w / High density res	idential	NC		NC		45	110	NC	NC	3	0.5	55	160	40
Management Limits f	or TPH in coarse so	oils	NC		NC		700	1000	2500	10000	NC	NC	NC	NC	NC

Notes to Table 13:

All results in mg/kg on a dry weight basis PID - Photoionisation Detector

CT - Concentration Threshold NC - No Criteria PQL - Practical Quantitation Limits

ESL apply from the ground surface to 2 m depth below the finished surface

Soil HSLs for vapour intrusion (mg/kg) based on sand soils with a contamination source within 1 m depth.



Table 14: Laboratory Results for PAH, OCP and OPP

Bore	Fill or Natural (F/N)	Total Positive PAH	B(a)P	B(a)P (TEQ)	Total PCB ⁽²⁾	Total OPP	Chlorphyriphos	Total OCP	Aldrin + Dieldrin	Chlordane	DDT	Heptachlor
BH1/0.2	F	0.4	0.06	<0.5	0.7	<1.2	<0.1	<2	<0.2	<0.1	<0.1	<0.1
BH1/0.45	F	3.8	0.4	0.5	0.7	<1.2	<0.1	<2	<0.2	<0.1	<0.1	<0.1
BH2/0.1	F	0.3	0.05	<0.5	0.7	<1.2	<0.1	<2	<0.2	<0.1	<0.1	<0.1
BH2/0.5	F	<0.05	<0.05	<0.5	0.7	<1.2	<0.1	<2	<0.2	<0.1	<0.1	<0.1
BH2/0.7	N	<0.05	<0.05	<0.5	0.7	<1.2	<0.1	<2	<0.2	<0.1	<0.1	<0.1
BH3/0.05	F	7	0.6	0.7	0.7	<1.2	<0.1	<2	<0.2	<0.1	<0.1	<0.1
BH3/0.8	N	<0.05	<0.05	<0.5	0.7	<1.2	<0.1	<2	<0.2	<0.1	<0.1	<0.1
BH4/0.3	F	0.3	0.06	<0.5	0.7	<1.2	<0.1	<2	<0.2	<0.1	<0.1	<0.1
D3 (BH4/0.3)	F	1.4	0.1	<0.5	0.7	<1.2	<0.1	<2	<0.2	<0.1	<0.1	<0.1
BH4/0.5	F	<0.05	<0.05	<0.5	0.7	<1.2	<0.1	<2	<0.2	<0.1	<0.1	<0.1
Laboratory PQL		0.05	0.05	0.5	0.1 ea	0.1 ea	0.1	0.1 ea	0.1 ea	0.1	0.1	0.1
General Solid Waste (CT1)		200	0.8	NC	50	NC	50	NC	50	50	50	NC
Restricted Solid Waste (CT2)		800	3.2	NC	50	1000	50	NC	50	50	50	NC
ENM RRO 2014 – Abs Max		<u>40</u>	<u>1</u>	NC	NC	NC	NC	NC	NC	NC	NC	NC
ENM RRO 2014 – Max Ave		20	0.5	NC	NC	NC	NC	NC	NC	NC	NC	NC
EIL/ESL Residential ⁽¹⁾		NC	0.7	NC	NC	NC	NC	NC	NC	NC	180	NC
NEPM HIL A		300	NC	3	1	NC	160	NC	6	50	NC	6

Notes to Table 14: All results in mg/kg on a dry weight basis

CT - Concentration Threshold

NA - Not Applicable

PID - Photoionisation Detector

PQL - Practical Quantitation Limits

Total PAH - Sum of positive and PQL values

1 - Health Based Criteria for Residential Land Use

2- PCB HILs relates to non-dioxin-like PCB only



Bore	Depth (m)	Description	Asbestos*
2	0.1	Filling	Not detected
3	0.05	Filling	Not detected
4	0.3	Filling	Not detected

Table 15: Laboratory Results of Asbestos Testing

Notes to Table 15:

*Not detected at the reporting limit of 0.1g/kg

11.1 Contamination Status

Ten (10) soil samples (including one field replicate) were analysed for the suite of testing outlined in Section 11. The results were compared against NEPM for Health Based Investigation / Screening Levels, Ecological Investigation / Screening Levels, Total Petroleum Hydrocarbon Management Limits for residential land use as discussed in Section 10.

All samples tested were below the relevant criteria for:

- Health investigation and screening levels;
- Ecological investigation and screening levels; and
- Total petroleum hydrocarbon management limits

There was no obvious visual or olfactory evidence of gross contamination (i.e. no obvious staining or odour) observed at the surface or within the investigation bores.

The laboratory results were generally consistent with the visual and olfactory "screening" that suggested the absence of gross contamination within the test bores.

Although hazard building material (HBM) including asbestos, were not observed within the bores, the presence of brick, tile and concrete fragments in the filling are indicative of the possible presence of HBM. There is, therefore, a risk of HBM in unobserved or untested parts of the site.

The site is considered to be suitable for the intended use, based on the results of the preliminary assessment. Due to the observed presence of building demolition materials in the upper filling, it is recommended that an unexpected finds protocol is incorporated with the site development as a precautionary measure.

11.2 Preliminary Waste Classification

The soil samples tested were within the maximum concentrations for General Solid Waste (Ref 3) with the exception of the sample of sandy clay filling in Bore 3, which recorded a lead concentration of 160 mg/L. Leachability testing (TCLP) was undertaken on this sample with total and leachable concentrations of less than the revised permissible concentrations for General Solid Waste.



In summary, based on the site historical information, site investigations and preliminary laboratory testing, the following waste classifications are provided:

Existing Filling

The fill materials tested are classified General Solid Waste (GSW) with reference to NSW EAP Waste Classification guidelines (Ref 3).

Selected fill materials not containing anthropogenic inclusions such as concrete or brick fragments may also be suitable for classification as Excavated Natural Material (ENM), although additional sampling and testing would be required once further details of the proposed earthworks are known. The results of the contamination testing undertaken during the present investigation and further testing should then be compared against the Excavated Natural Material Order (Ref 4).

It is recommended that during construction an inspection regime should be implemented to identify any areas of filling which may warrant further assessment. In this regard, it is noted that assessment of materials under covered areas (i.e. pavements and building slabs) was not possible during the present investigation. The inspection regime should include the following:

- Stripping of the overlying filling over the excavation area;
- Inspection of the exposed soils by a geo-environmental engineer to assess for the presence of material which may affect the waste classification;
- Supplementary laboratory testing of soil for characterisation (where required); and
- Regular inspections and testing during construction to ensure that the excavated materials are appropriately handled and that material different to those encountered during the investigation are appropriate assessed.

Natural Soils and Bedrock

The underlying natural soils, described as orange brown clay and the underlying bedrock would be classified VENM, subject to appropriate segregation of upper fill materials. VENM would be suitable for off-site re-use from a contamination standpoint, subject to prior acceptance by the receptor site/relevant authority to receive the material. The natural soils and bedrock should not be mixed/cross contaminated with non-VENM materials (e.g. overlying filling, topsoil or anthropogenic inclusions). During construction an unexpected finds protocol should be implemented for the site to outline how to handled, assess and dispose of any materials different to those observed during the investigation which may be encountered during the proposed works.

12. References

- 1. National Environmental Protection Council (NEPC), "National Environmental Protection (Assessment of Site Contamination) Measures", 1999 (amended 2013).
- 2. Douglas Partners Pty Ltd, "Report on Geotechnical Investigation, Proposed Unit Development, 3 Ellis Street, Chatswood", Project 91234.00, dated December 2017.
- 3. NSW EPA, 'Waste Classification Guidelines, Part 1: Classifying Waste', November 2014.



- 4. NSW EPA, Resource Recovery Order under Part 9, Clause 93 of the Protection of the Environment Operations (Waste) Regulation 2014 "The Excavated Natural Material Order 2014".
- 5. Department of Urban Affairs and Planning, Environmental Protection Authority, Managing Land Contamination, "Planning Guidelines, SEPP 55 Remediation of Land", 1998.

13. Limitations

Douglas Partners Pty Ltd (DP) has prepared this report (or services) for this project at 3 Ellis Street, Chatswood in accordance with DP's proposal NCL170688 dated 8 November 2017 and acceptance received from Mr Wesley Chong of MPG AU Pty Ltd dated 9 November 2017. The work was carried out under DP's Conditions of Engagement. This report is provided for the exclusive use of MPG AU Pty Ltd for this project only and for the purposes as described in the report. It should not be used by or relied upon for other projects or purposes on the same or other site or by a third party. Any party so relying upon this report beyond its exclusive use and purpose as stated above, and without the express written consent of DP, does so entirely at its own risk and without recourse to DP for any loss or damage. In preparing this report DP has necessarily relied upon information provided by the client and/or their agents.

Asbestos has not been detected by observation or by laboratory analysis, either on the surface of the site, or in filling materials at the test locations sampled and analysed. Building demolition materials, such as tile and brick fragments, were, however, located in previous below-ground filling, and these are considered as indicative of the possible presence of hazardous building materials (HBM), including asbestos.

Although the sampling plan adopted for this investigation is considered appropriate to achieve the stated project objectives, there are necessarily parts of the site that have not been sampled and analysed. This is either due to undetected variations in ground conditions or to budget constraints, or to parts of the site being inaccessible and not available for inspection/sampling. It is therefore considered possible that HBM, including asbestos, may be present in unobserved or untested parts of the site, between and beyond sampling locations, and hence no warranty can be given that asbestos is not present.

The results provided in the report are indicative of the sub-surface conditions on the site only at the specific sampling and/or testing locations, and then only to the depths investigated and at the time the work was carried out. Sub-surface conditions can change abruptly due to variable geological processes and also as a result of human influences. Such changes may occur after DP's field testing has been completed.

DP's advice is based upon the conditions encountered during this investigation. The accuracy of the advice provided by DP in this report may be affected by undetected variations in ground conditions across the site between and beyond the sampling and/or testing locations. The advice may also be limited by budget constraints imposed by others or by site accessibility.



This report must be read in conjunction with all of the attached and should be kept in its entirety without separation of individual pages or sections. DP cannot be held responsible for interpretations or conclusions made by others unless they are supported by an expressed statement, interpretation, outcome or conclusion stated in this report.

This report, or sections from this report, should not be used as part of a specification for a project, without review and agreement by DP. This is because this report has been written as advice and opinion rather than instructions for construction.

The contents of this report do not constitute formal design components such as are required, by the Health and Safety Legislation and Regulations, to be included in a Safety Report specifying the hazards likely to be encountered during construction and the controls required to mitigate risk. This design process requires risk assessment to be undertaken, with such assessment being dependent upon factors relating to likelihood of occurrence and consequences of damage to property and to life. This, in turn, requires project data and analysis presently beyond the knowledge and project role respectively of DP. DP may be able, however, to assist the client in carrying out a risk assessment of potential hazards contained in the Comments section of this report, as an extension to the current scope of works, if so requested, and provided that suitable additional information is made available to DP. Any such risk assessment would, however, be necessarily restricted to the environmental components set out in this report and to their application by the project designers to project design, construction, maintenance and demolition.

Douglas Partners Pty Ltd

Appendix A

About This Report Sampling Methods Soil Descriptions Rock Descriptions Symbols and Abbreviations



Introduction

These notes have been provided to amplify DP's report in regard to classification methods, field procedures and the comments section. Not all are necessarily relevant to all reports.

DP's reports are based on information gained from limited subsurface excavations and sampling, supplemented by knowledge of local geology and experience. For this reason, they must be regarded as interpretive rather than factual documents, limited to some extent by the scope of information on which they rely.

Copyright

This report is the property of Douglas Partners Pty Ltd. The report may only be used for the purpose for which it was commissioned and in accordance with the Conditions of Engagement for the commission supplied at the time of proposal. Unauthorised use of this report in any form whatsoever is prohibited.

Borehole and Test Pit Logs

The borehole and test pit logs presented in this report are an engineering and/or geological interpretation of the subsurface conditions, and their reliability will depend to some extent on frequency of sampling and the method of drilling or excavation. Ideally, continuous undisturbed sampling or core drilling will provide the most reliable assessment, but this is not always practicable or possible to justify on economic grounds. In any case the boreholes and test pits represent only a very small sample of the total subsurface profile.

Interpretation of the information and its application to design and construction should therefore take into account the spacing of boreholes or pits, the frequency of sampling, and the possibility of other than 'straight line' variations between the test locations.

Groundwater

Where groundwater levels are measured in boreholes there are several potential problems, namely:

 In low permeability soils groundwater may enter the hole very slowly or perhaps not at all during the time the hole is left open;

- A localised, perched water table may lead to an erroneous indication of the true water table;
- Water table levels will vary from time to time with seasons or recent weather changes. They may not be the same at the time of construction as are indicated in the report; and
- The use of water or mud as a drilling fluid will mask any groundwater inflow. Water has to be blown out of the hole and drilling mud must first be washed out of the hole if water measurements are to be made.

More reliable measurements can be made by installing standpipes which are read at intervals over several days, or perhaps weeks for low permeability soils. Piezometers, sealed in a particular stratum, may be advisable in low permeability soils or where there may be interference from a perched water table.

Reports

The report has been prepared by qualified personnel, is based on the information obtained from field and laboratory testing, and has been undertaken to current engineering standards of interpretation and analysis. Where the report has been prepared for a specific design proposal, the information and interpretation may not be relevant if the design proposal is changed. If this happens, DP will be pleased to review the report and the sufficiency of the investigation work.

Every care is taken with the report as it relates to interpretation of subsurface conditions, discussion of geotechnical and environmental aspects, and recommendations or suggestions for design and construction. However, DP cannot always anticipate or assume responsibility for:

- Unexpected variations in ground conditions. The potential for this will depend partly on borehole or pit spacing and sampling frequency;
- Changes in policy or interpretations of policy by statutory authorities; or
- The actions of contractors responding to commercial pressures.

If these occur, DP will be pleased to assist with investigations or advice to resolve the matter.

About this Report

Site Anomalies

In the event that conditions encountered on site during construction appear to vary from those which were expected from the information contained in the report, DP requests that it be immediately notified. Most problems are much more readily resolved when conditions are exposed rather than at some later stage, well after the event.

Information for Contractual Purposes

Where information obtained from this report is provided for tendering purposes, it is recommended that all information, including the written report and discussion, be made available. In circumstances where the discussion or comments section is not relevant to the contractual situation, it may be appropriate to prepare a specially edited document. DP would be pleased to assist in this regard and/or to make additional report copies available for contract purposes at a nominal charge.

Site Inspection

The company will always be pleased to provide engineering inspection services for geotechnical and environmental aspects of work to which this report is related. This could range from a site visit to confirm that conditions exposed are as expected, to full time engineering presence on site.

Sampling

Sampling is carried out during drilling or test pitting to allow engineering examination (and laboratory testing where required) of the soil or rock.

Disturbed samples taken during drilling provide information on colour, type, inclusions and, depending upon the degree of disturbance, some information on strength and structure.

Undisturbed samples are taken by pushing a thinwalled sample tube into the soil and withdrawing it to obtain a sample of the soil in a relatively undisturbed state. Such samples yield information on structure and strength, and are necessary for laboratory determination of shear strength and compressibility. Undisturbed sampling is generally effective only in cohesive soils.

Test Pits

Test pits are usually excavated with a backhoe or an excavator, allowing close examination of the insitu soil if it is safe to enter into the pit. The depth of excavation is limited to about 3 m for a backhoe and up to 6 m for a large excavator. A potential disadvantage of this investigation method is the larger area of disturbance to the site.

Large Diameter Augers

Boreholes can be drilled using a rotating plate or short spiral auger, generally 300 mm or larger in diameter commonly mounted on a standard piling rig. The cuttings are returned to the surface at intervals (generally not more than 0.5 m) and are disturbed but usually unchanged in moisture content. Identification of soil strata is generally much more reliable than with continuous spiral flight augers, and is usually supplemented by occasional undisturbed tube samples.

Continuous Spiral Flight Augers

The borehole is advanced using 90-115 mm diameter continuous spiral flight augers which are withdrawn at intervals to allow sampling or in-situ testing. This is a relatively economical means of drilling in clays and sands above the water table. Samples are returned to the surface, or may be collected after withdrawal of the auger flights, but they are disturbed and may be mixed with soils from the sides of the hole. Information from the drilling (as distinct from specific sampling by SPTs or undisturbed samples) is of relatively low reliability, due to the remoulding, possible mixing or softening of samples by groundwater.

Non-core Rotary Drilling

The borehole is advanced using a rotary bit, with water or drilling mud being pumped down the drill rods and returned up the annulus, carrying the drill cuttings. Only major changes in stratification can be determined from the cuttings, together with some information from the rate of penetration. Where drilling mud is used this can mask the cuttings and reliable identification is only possible from separate sampling such as SPTs.

Continuous Core Drilling

A continuous core sample can be obtained using a diamond tipped core barrel, usually with a 50 mm internal diameter. Provided full core recovery is achieved (which is not always possible in weak rocks and granular soils), this technique provides a very reliable method of investigation.

Standard Penetration Tests

Standard penetration tests (SPT) are used as a means of estimating the density or strength of soils and also of obtaining a relatively undisturbed sample. The test procedure is described in Australian Standard 1289, Methods of Testing Soils for Engineering Purposes - Test 6.3.1.

The test is carried out in a borehole by driving a 50 mm diameter split sample tube under the impact of a 63 kg hammer with a free fall of 760 mm. It is normal for the tube to be driven in three successive 150 mm increments and the 'N' value is taken as the number of blows for the last 300 mm. In dense sands, very hard clays or weak rock, the full 450 mm penetration may not be practicable and the test is discontinued.

The test results are reported in the following form.

 In the case where full penetration is obtained with successive blow counts for each 150 mm of, say, 4, 6 and 7 as:

 In the case where the test is discontinued before the full penetration depth, say after 15 blows for the first 150 mm and 30 blows for the next 40 mm as:

15, 30/40 mm

Sampling Methods

The results of the SPT tests can be related empirically to the engineering properties of the soils.

Dynamic Cone Penetrometer Tests / Perth Sand Penetrometer Tests

Dynamic penetrometer tests (DCP or PSP) are carried out by driving a steel rod into the ground using a standard weight of hammer falling a specified distance. As the rod penetrates the soil the number of blows required to penetrate each successive 150 mm depth are recorded. Normally there is a depth limitation of 1.2 m, but this may be extended in certain conditions by the use of extension rods. Two types of penetrometer are commonly used.

- Perth sand penetrometer a 16 mm diameter flat ended rod is driven using a 9 kg hammer dropping 600 mm (AS 1289, Test 6.3.3). This test was developed for testing the density of sands and is mainly used in granular soils and filling.
- Cone penetrometer a 16 mm diameter rod with a 20 mm diameter cone end is driven using a 9 kg hammer dropping 510 mm (AS 1289, Test 6.3.2). This test was developed initially for pavement subgrade investigations, and correlations of the test results with California Bearing Ratio have been published by various road authorities.

Soil Descriptions

Description and Classification Methods

The methods of description and classification of soils and rocks used in this report are based on Australian Standard AS 1726-1993, Geotechnical Site Investigations Code. In general, the descriptions include strength or density, colour, structure, soil or rock type and inclusions.

Soil Types

Soil types are described according to the predominant particle size, qualified by the grading of other particles present:

Туре	Particle size (mm)
Boulder	>200
Cobble	63 - 200
Gravel	2.36 - 63
Sand	0.075 - 2.36
Silt	0.002 - 0.075
Clay	<0.002

The sand and gravel sizes can be further subdivided as follows:

Туре	Particle size (mm)
Coarse gravel	20 - 63
Medium gravel	6 - 20
Fine gravel	2.36 - 6
Coarse sand	0.6 - 2.36
Medium sand	0.2 - 0.6
Fine sand	0.075 - 0.2

The proportions of secondary constituents of soils are described as:

Term	Proportion	Example
And	Specify	Clay (60%) and Sand (40%)
Adjective	20 - 35%	Sandy Clay
Slightly	12 - 20%	Slightly Sandy Clay
With some	5 - 12%	Clay with some sand
With a trace of	0 - 5%	Clay with a trace of sand

Definitions of grading terms used are:

- Well graded a good representation of all particle sizes
- Poorly graded an excess or deficiency of particular sizes within the specified range
- Uniformly graded an excess of a particular particle size
- Gap graded a deficiency of a particular particle size with the range

Cohesive Soils

s Pai

Cohesive soils, such as clays, are classified on the basis of undrained shear strength. The strength may be measured by laboratory testing, or estimated by field tests or engineering examination. The strength terms are defined as follows:

Description	Abbreviation	Undrained shear strength (kPa)
Very soft	VS	<12
Soft	S	12 - 25
Firm	f	25 - 50
Stiff	st	50 - 100
Very stiff	vst	100 - 200
Hard	h	>200

Cohesionless Soils

Cohesionless soils, such as clean sands, are classified on the basis of relative density, generally from the results of standard penetration tests (SPT), cone penetration tests (CPT) or dynamic penetrometers (PSP). The relative density terms are given below:

Relative Density	Abbreviation	SPT N value	CPT qc value (MPa)
Very loose	vl	<4	<2
Loose		4 - 10	2 -5
Medium dense	md	10 - 30	5 - 15
Dense	d	30 - 50	15 - 25
Very dense	vd	>50	>25

Soil Descriptions

Soil Origin

It is often difficult to accurately determine the origin of a soil. Soils can generally be classified as:

- Residual soil derived from in-situ weathering of the underlying rock;
- Transported soils formed somewhere else and transported by nature to the site; or
- Filling moved by man.

Transported soils may be further subdivided into:

- Alluvium river deposits
- Lacustrine lake deposits
- Aeolian wind deposits
- Littoral beach deposits
- Estuarine tidal river deposits
- Talus scree or coarse colluvium
- Slopewash or Colluvium transported downslope by gravity assisted by water. Often includes angular rock fragments and boulders.

Rock Descriptions

Rock Strength

Rock strength is defined by the Point Load Strength Index $(Is_{(50)})$ and refers to the strength of the rock substance and not the strength of the overall rock mass, which may be considerably weaker due to defects. The test procedure is described by Australian Standard 4133.4.1 - 1993. The terms used to describe rock strength are as follows:

Term	Abbreviation	Point Load Index Is ₍₅₀₎ MPa	Approx Unconfined Compressive Strength MPa*
Extremely low	EL	<0.03	<0.6
Very low	VL	0.03 - 0.1	0.6 - 2
Low	L	0.1 - 0.3	2 - 6
Medium	М	0.3 - 1.0	6 - 20
High	Н	1 - 3	20 - 60
Very high	VH	3 - 10	60 - 200
Extremely high	EH	>10	>200

* Assumes a ratio of 20:1 for UCS to Is₍₅₀₎

Degree of Weathering

The degree of weathering of rock is classified as follows:

Term	Abbreviation	Description
Extremely weathered	EW	Rock substance has soil properties, i.e. it can be remoulded and classified as a soil but the texture of the original rock is still evident.
Highly weathered	HW	Limonite staining or bleaching affects whole of rock substance and other signs of decomposition are evident. Porosity and strength may be altered as a result of iron leaching or deposition. Colour and strength of original fresh rock is not recognisable
Moderately weathered	MW	Staining and discolouration of rock substance has taken place
Slightly weathered	SW	Rock substance is slightly discoloured but shows little or no change of strength from fresh rock
Fresh stained	Fs	Rock substance unaffected by weathering but staining visible along defects
Fresh	Fr	No signs of decomposition or staining

Degree of Fracturing

The following classification applies to the spacing of natural fractures in diamond drill cores. It includes bedding plane partings, joints and other defects, but excludes drilling breaks.

Term	Description
Fragmented	Fragments of <20 mm
Highly Fractured	Core lengths of 20-40 mm with some fragments
Fractured	Core lengths of 40-200 mm with some shorter and longer sections
Slightly Fractured	Core lengths of 200-1000 mm with some shorter and loner sections
Unbroken	Core lengths mostly > 1000 mm

Rock Descriptions

Rock Quality Designation

The quality of the cored rock can be measured using the Rock Quality Designation (RQD) index, defined as:

where 'sound' rock is assessed to be rock of low strength or better. The RQD applies only to natural fractures. If the core is broken by drilling or handling (i.e. drilling breaks) then the broken pieces are fitted back together and are not included in the calculation of RQD.

Stratification Spacing

For sedimentary rocks the following terms may be used to describe the spacing of bedding partings:

Term	Separation of Stratification Planes
Thinly laminated	< 6 mm
Laminated	6 mm to 20 mm
Very thinly bedded	20 mm to 60 mm
Thinly bedded	60 mm to 0.2 m
Medium bedded	0.2 m to 0.6 m
Thickly bedded	0.6 m to 2 m
Very thickly bedded	> 2 m

Symbols & Abbreviations

Introduction

These notes summarise abbreviations commonly used on borehole logs and test pit reports.

Drilling or Excavation Methods

С	Core drilling
R	Rotary drilling
SFA	Spiral flight augers
NMLC	Diamond core - 52 mm dia
NQ	Diamond core - 47 mm dia
HQ	Diamond core - 63 mm dia
PQ	Diamond core - 81 mm dia

Water

\triangleright	Water seep
\bigtriangledown	Water level

Sampling and Testing

- A Auger sample
- B Bulk sample
- D Disturbed sample
- E Environmental sample
- Undisturbed tube sample (50mm)
- W Water sample
- pp Pocket penetrometer (kPa)
- PID Photo ionisation detector
- PL Point load strength Is(50) MPa
- S Standard Penetration Test V Shear vane (kPa)

Description of Defects in Rock

The abbreviated descriptions of the defects should be in the following order: Depth, Type, Orientation, Coating, Shape, Roughness and Other. Drilling and handling breaks are not usually included on the logs.

Defect Type

В	Bedding plane
Cs	Clay seam
Cv	Cleavage
Cz	Crushed zone
Ds	Decomposed seam
F	Fault
J	Joint
Lam	Lamination
Pt	Parting
Sz	Sheared Zone
V	Vein

Orientation

The inclination of defects is always measured from the perpendicular to the core axis.

h horizontal

21

- v vertical
- sh sub-horizontal
- sv sub-vertical

Coating or Infilling Term

cln	clean
со	coating
he	healed
inf	infilled
stn	stained
ti	tight
vn	veneer

Coating Descriptor

ca	calcite
cbs	carbonaceous
cly	clay
fe	iron oxide
mn	manganese
slt	silty

Shape

cu	curved
ir	irregular
pl	planar
st	stepped
un	undulating

Roughness

ро	polished
ro	rough
sl	slickensided
sm	smooth
vr	very rough

Other

fg	fragmented
bnd	band
qtz	quartz

Symbols & Abbreviations

Graphic Symbols for Soil and Rock

General

0	

Asphalt Road base

Concrete

Filling

Soils



Topsoil

Peat Clay

Silty clay

Sandy clay

Gravelly clay

Shaly clay

Silt

Clayey silt

Sandy silt

Sand

Clayey sand

Silty sand

Gravel

Sandy gravel



Talus

Sedimentary Rocks



Limestone

·____.

Metamorphic Rocks

 >
 >
 >
 >
 >
 >
 >
 >
 >
 >
 >
 >
 >
 >
 >
 >
 >
 >
 >
 >
 >
 >
 >
 >
 >
 >
 >
 >
 >
 >
 >
 >
 >
 >
 >
 >
 >
 >
 >
 >
 >
 >
 >
 >
 >
 >
 >
 >
 >
 >
 >
 >
 >
 >
 >
 >
 >
 >
 >
 >
 >
 >
 >
 >
 >
 >
 >
 >
 >
 >
 >
 >
 >
 >
 >
 >
 >
 >
 >
 >
 >
 >
 >
 >
 >
 >
 >
 >
 >
 >
 >
 >
 >
 >
 >
 >
 >
 >
 >
 >
 >
 >
 >
 >
 >
 >
 >

Slate, phyllite, schist

Quartzite

Gneiss

Igneous Rocks



Granite

Dolerite, basalt, andesite

Dacite, epidote

Tuff, breccia

Porphyry

Appendix B

Site History Information



Certificate No: Receipt No: Issue date: Customer Ref: 39294 1788906 11-Aug-2017 45899695:23853

SAI Global Property Pty Ltd Level 3/355 Spencer St WEST MELBOURNE VIC 3003

Property Location: 8/3 Ellis Street, CHATSWOOD NSW 2067.

Legal Description: LOT 8 SP 2715

Disclaimer

- 1. The information provided in this certificate has been obtained from Council's records. The Council advises that:
 - (a) other authorities may hold information in respect of the property not contained in the Council's records; and
 - (b) the Council's records themselves may not be complete or accurate in respect of the property.
- 2. The instrument(s) referred to in this certificate may contain other important information in respect to the property. In order to understand the effects of the instrument(s) on the property, the Council advises that the whole of each instrument(s) should be read and considered. This certificate cannot be used as a substitute for reading the whole of the instrument(s) referred to in the certificate.
- 3. It may be appropriate or necessary to obtain legal or other expert advice in respect of the matters contained in the certificate or the instruments referred to in the certificate.
- 4. The Council cannot and will not accept any liability in respect of any error, inaccuracy, or omission in this certificate.

Debra Just GENERAL MANAGER

(Computer printed copy - No signature required)

Willoughby City Council 31 Victor Street Chatswood NSW 2067 PO Box 57 Chatswood NSW 2057 www.willoughby.nsw.gov.au
 Phone 02 9777 1000 Fax 02 9777 1038
 Page 1 of 9

 Email email@willoughby.nsw.gov.au
 ABN 47 974 826 099

Certificate No:	39294
Receipt No:	1788906
Issue date: Customer Ref:	11-Aug-2017 45899695:23853

1. RELEVANT PLANNING INSTRUMENTS AND DEVELOPMENT CONTROL PLANS

(1) Environmental Planning Instruments

As at the date of this certificate the above mentioned land is affected by the following environmental planning instruments:

Willoughby Local Environmental Plan 2012

State Environmental Planning Policy No. 19 - Bushland in Urban Areas State Environmental Planning Policy No. 21 - Caravan Parks State Environmental Planning Policy No. 30 - Intensive Agriculture State Environmental Planning Policy No. 32 - Urban Consolidation (Redevelopment of Urban Land) State Environmental Planning Policy No. 33 - Hazardous and Offensive Development State Environmental Planning Policy No. 50 - Canal Estate Development State Environmental Planning Policy No. 55 - Remediation of Land State Environmental Planning Policy No. 62 - Sustainable Aquaculture State Environmental Planning Policy No. 64 - Advertising and Signage State Environmental Planning Policy No. 65 - Design Quality of Residential Flat Development State Environmental Planning Policy No. 70 - Affordable Housing (Revised Schemes) State Environmental Planning Policy (Major Development) 2005 State Environmental Planning Policy (Infrastructure) 2007 State Environmental Planning Policy (Miscellaneous Consent Provisions) 2007 State Environmental Planning Policy (Mining, Petroleum Production and Extractive Industries) 2007 State Environmental Planning Policy (Exempt and Complying Development Codes) 2008 State Environmental Planning Policy (Affordable Rental Housing) 2009 State Environmental Planning Policy (State and Regional Development) 2011 State Environmental Planning Policy (Housing for Seniors or People with a Disability) 2004 State Environmental Planning Policy (Building Sustainability Index: BASIX) 2004 Sydney Regional Environmental Plan (Sydney Harbour Catchment) 2005

(2) Proposed Environmental Planning Instruments

As at the date of this certificate the above mentioned land is affected by the following proposed environmental planning instruments:

Draft State Environmental Planning Policy (Infrastructure) Amendment (Review) 2016

Draft State Environmental Planning Policy (Educational Establishments and Child Care Facilities) 2017

WILLOUGHBY CITY COUNCIL	Certificate No:	39294
	Receipt No:	1788906
	Issue date:	11-Aug-2017
	Customer Ref:	45899695:23853

(3) Development Control Plans

As at the date of this certificate the above mentioned land is affected by the following development control plans:

Development Control Plan 2005 - Sydney Foreshore and Waterways Area

The plan applies to all development proposals within the foreshores and waterways area identified in SREP (Sydney Harbour Catchment) 2005 - (Refer to the Foreshores and Waterways Area Map).

Willoughby Development Control Plan

2. ZONING AND LAND USE

(a) Zone Identity

R4 High Density Residential

(b), (c), (d) (Development)

Zone R4 High Density Residential – under Willoughby Local Environmental Plan 2012

Objectives of zone

- To provide for the housing needs of the community within a high density residential environment.
- To provide a variety of housing types within a high density residential environment.
- To enable other land uses that provide facilities or services to meet the day to day needs of residents.
- To allow for increased residential density in accessible locations, while minimising the potential for adverse impacts of such increased density on the efficiency and safety of the road network.
- To encourage innovative design in providing a comfortable and sustainable living environment that also has regard to solar access, privacy, noise, views, vehicular access, parking and landscaping.

Permitted without consent

Nil

Permitted with consent

Boarding houses; Child care centres; Community facilities; Home businesses; Home occupations; Neighbourhood shops; Places of public worship; Recreation areas; Residential flat buildings; Respite day care centres; Roads; Shop top housing.

Prohibited

Any development not specified in item 2 or 3.

NOTE: You are advised that in addition to the matters set out above, the instrument may make further provisions with respect to the purposes for which development may be carried out on the land without consent and with consent and the purposes for which development of the land is prohibited. Applicants are advised that they should

WILLOUGHBY	
CITY COUNCIL	

Certificate No:	39294
Receipt No:	1788906
Issue date:	11-Aug-2017
Customer Ref:	45899695:23853

read the whole of the instrument(s) in order to determine whether that instrument prohibits, restricts or otherwise relates to the development of the land.

(e) Development Standards applying to the land fixing minimum dimensions for the erection of a dwelling house?

No

(NB: the erection of a dwelling house on the land requires development consent to be obtained which will require assessment of the particular application under section 79C of the Act. The Council makes no representation that development consent will be granted to any application.)

(f) Critical Habitat

- -

(g) Conservation Area

- -

(h) Heritage Item

3. COMPLYING DEVELOPMENT

NOTE: This certificate only addresses matters raised in Clauses 1.17A (1) (c) to (e), (2), (3) and (4), 1.18 (1) (c3) and 1.19 of State Environmental Planning Policy (Exempt and Complying Development Codes) 2008. It is your responsibility to ensure that the development is permissible with consent in the land use zone and that you comply with any other requirements of the State Environmental Planning Policy (Exempt and Complying Development Codes) 2008 including Clauses 1.18 and 1.20 of that Policy, the Complying Development Codes in Parts 3 to 8 of that Policy, and the Willoughby Local Environmental Plan 2012. Failure to comply with these provisions may mean that a Complying Development Codes) 2008 is invalid.

(a) General Housing Code and Rural Housing Code

The land is land on which complying development may be carried out under these Codes.

(b) Housing Alterations Code and General Development Code

The land is land on which complying development may be carried out under these Codes.

WILLOUGHBY CITY COUNCIL

 Certificate No:
 39294

 Receipt No:
 1788906

 Issue date:
 11-Aug-2017

 Customer Ref:
 45899695:23853

(c) Commercial and Industrial Alterations Code

The land is land on which complying development may be carried out under this Code.

(d) Commercial and Industrial (New Buildings and Additions) Code

The land is land on which complying development may be carried out under this Code.

(e) Subdivisions Code

The land is land on which complying development may be carried out under this Code.

(f) Demolition Code

The land is land on which complying development may be carried out under this Code.

(g) Fire Safety Code

The land is land on which complying development may be carried out under this Code.

(h) Container Recycling Facilities Code

The land is land on which complying development may be carried out under this Code.

4. COASTAL PROTECTION

The land is not affected by Section 38 or 39 of the Coastal Protection Act 1979, (as advised by the Department of Public Works).

4A CERTAIN INFORMATION RELATING TO BEACHES AND COASTS

- (1) --
- (2) -
- (3) -

4B ANNUAL CHARGES UNDER LOCAL GOVERNMENT ACT 1993 FOR COASTAL PROTECTION SERVICES THAT RELATE TO EXISTING COASTAL PROTECTION WORKS.

WILLOUGHBY CITY COUNCIL

 Certificate No:
 39294

 Receipt No:
 1788906

 Issue date:
 11-Aug-2017

 Customer Ref:
 45899695:23853

5. MINE SUBSIDENCE

The land is not within a proclaimed mine subsidence district under Section 15 of the Mine Subsidence Compensation Act, 1961.

6. ROAD WIDENING AND REALIGNMENT

The land is not affected by road widening or road realignment under:-

1) Division 2 of Part 3 of the Roads Act 1993; or

2) An Environmental Planning Instrument; or

3) A resolution of Council.

7. COUNCIL AND OTHER PUBLIC AUTHORITY POLICIES ON HAZARD RISK

The land is not affected by a policy adopted by any other public authority and notified to the Council for the express purpose of its adoption by that authority being referred to in planning certificates issued by the Council, that restricts the development of the land because of the likelihood of land slip, bushfire, tidal inundation, subsidence, acid sulphate soils or any other risk (other than flooding).

It is the Council's policy to consider previous land uses to determine whether land may be affected by contamination which restricts or prohibits the carrying out of development on the land. Depending on the previous uses of the land, the applicant may be required to investigate possible site contamination and/or carry out remediation as part of any proposed development and the development potential of the site may be restricted or prohibited. This is assessed by the Council on a case-by-case basis.

The Council will have regard to Clause 6.1 Acid Sulfate Soils of Willoughby Local Environmental Plan 2012 and the Acid Sulfate Soils Map in assessing any development applications relating to the land.

7A FLOOD RELATED DEVELOPMENT CONTROLS INFORMATION

- (1) Development on that land or part of the land for the purposes of dwelling houses, dual occupancies, multi-dwelling housing or residential flat buildings (not including development for the purposes of group homes or seniors housing) is not subject to flood related development controls
- (2) Development on that land or part of the land for any other purpose is not subject to flood related development controls

NB. This response does not imply that development for particular purposes is permissible on the land. Development is permissible in accordance with the zoning and landuse as set out in Question 2. ZONING AND LANDUSE of this Certificate.

Certificate No:	39294
Receipt No:	1788906
Issue date:	11-Aug-2017
Customer Ref:	45899695:23853

Based on the information currently available from Council's flood maps, this land is not affected by overland flooding. However, Council reviews flood studies on an on-going basis and new information may become available in future which may alter the flood affectation status of the subject parcel of land.

It is important to note that in some circumstances, a piece of land may experience inundation as a result of the creation of stormwater detention basins, channels or flow paths after the development of the land. The applicant is therefore advised to engage the services of a suitably qualified engineer to investigate whether remedial measures should be adopted to minimise the effects of any such inundation.

8. LAND RESERVED FOR ACQUISITION

The land is not affected by any environmental planning instrument, deemed environmental planning instrument or draft environmental planning instruments which provides for the acquisition of the land by a public authority, as referred to in section 27 of the Act.

9. CONTRIBUTION PLANS

WILLOUGHBY CITY COUNCIL

Chatswood CBD Section 94A Development Contributions Plan 2011

9A. BIODIVERSITY CERTIFIED LAND

- -

10. BIOBANKING AGREEMENTS

11. BUSH FIRE PRONE LAND

The land has not been identified as bush fire prone under the Rural Fires and Environmental Legislation Amendment Act 2002.

12. PROPERTY VEGETATION PLANS

13. ORDERS UNDER TREES (DISPUTES BETWEEN NEIGHBOURS) ACT 2006

- -

WILLOUGHBY CITY COUNCIL	Certificate No:	39294
	Receipt No:	1788906
	Issue date:	11-Aug-2017
	Customer Ref:	45899695:23853

14. DIRECTIONS UNDER PART 3A

- -

15. SITE COMPATIBILITY CERTIFICATES AND CONDITIONS AFFECTING SENIORS HOUSING

- -
- 16. SITE COMPATIBILITY CERTIFICATES FOR INFRASTRUCTURE
- -
- 17. SITE COMPATIBILITY CERTIFICATES AND CONDITIONS FOR AFFORDABLE RENTAL HOUSING
- ----
- 18. PAPER SUBDIVISION INFORMATION
- -
- **19. SITE VERIFICATION CERTIFICATES**
- -
- 20. LOOSE-FILL ASBESTOS INSULATION

- -

In addition to the information provided above, the following information is provided in respect of the abovementioned land.

- -

NOTES:

Hand written or typed items appearing on this certificate at the time of issue are to be read as forming part of this certificate.

WILLOUGHBY CITY COUNCIL
 Certificate No:
 39294

 Receipt No:
 1788906

 Issue date:
 11-Aug-2017

 Customer Ref:
 45899695:23853

In accordance with Section 149(5) and subject to Section 149(6) of the Environmental Planning and Assessment Act 1979, the following additional information is provided in respect of the abovementioned land:

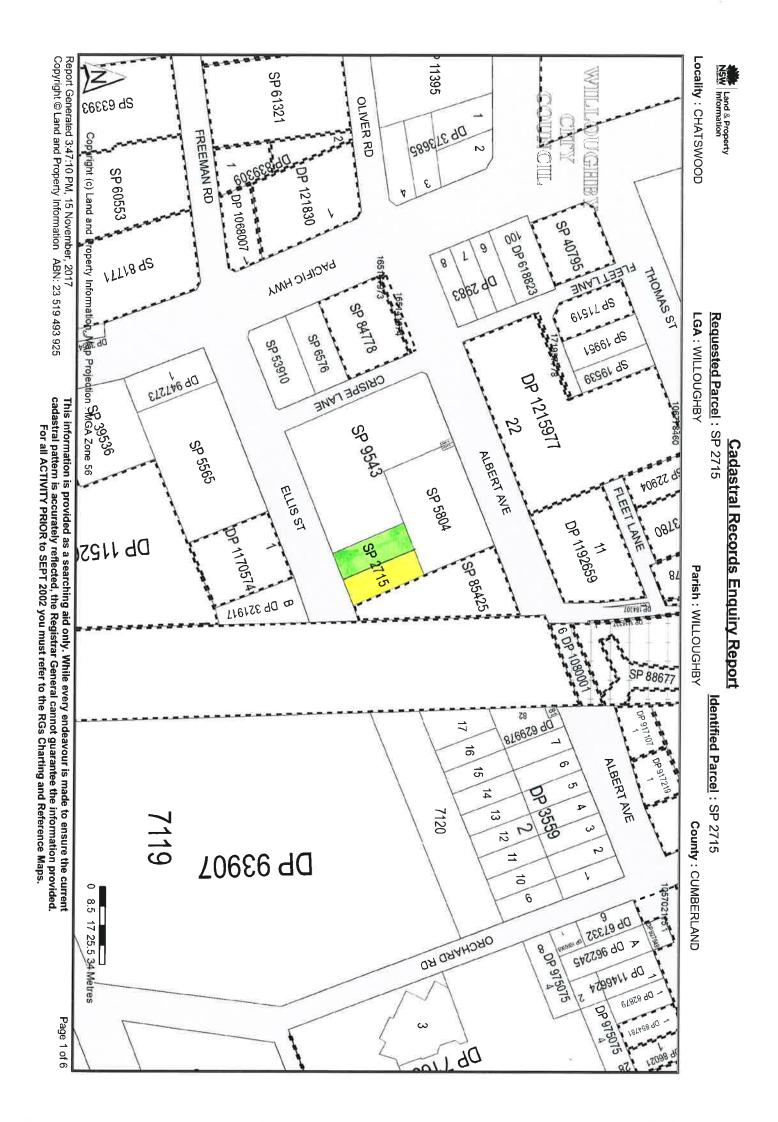
Under Clause 5.10 of Willoughby Local Environmental Plan 2012 the Council, before granting consent to development on land in the vicinity of a heritage item or a heritage conservation area, may require the assessment of the effect the proposed development has on the heritage significance of the heritage item or heritage conservation area concerned.

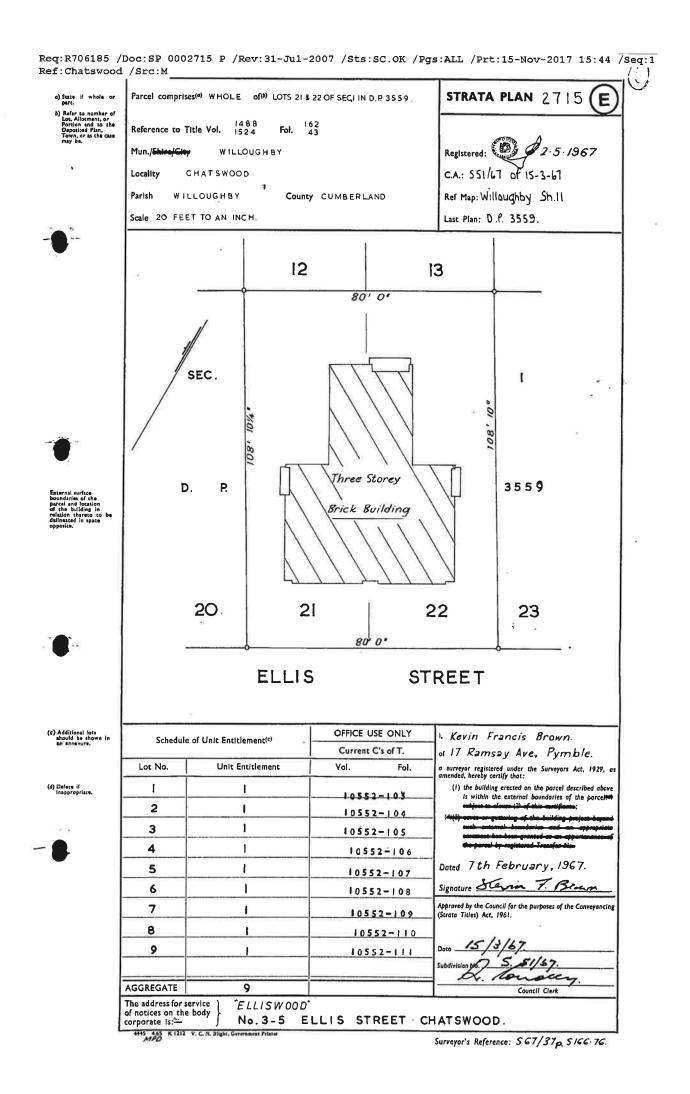
The land is subject to Clause 5.9 Preservation of trees or vegetation of Willoughby Local Environmental Plan 2012 and Part C.9 Preservation of trees or vegetation of Willoughby Development Control Plan. Further information on the preservation of trees and vegetation can be obtained from Council and on Council's website.

Council is unaware of whether the current use is in accordance with an approval which may have been issued. You are advised to rely on your own enquiries.

Registers of Planning Consents and Subdivision Approvals may be inspected at the Council offices for particulars relating to Development Consents / Subdivision Approvals which may have been issued for use or development of the land.

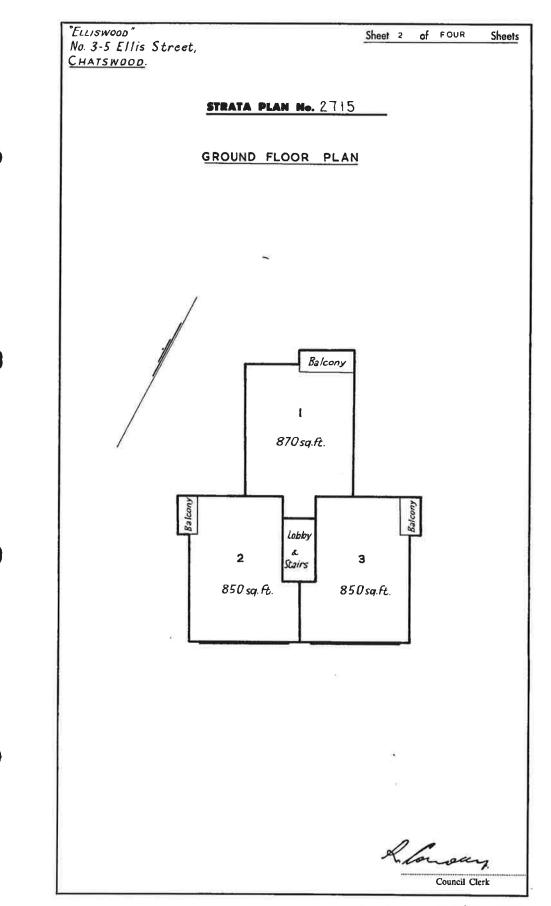
Council has not received notification from the Heritage Council of New South Wales that the property is subject to a Conservation Order or notice under the Heritage Act, 1977.





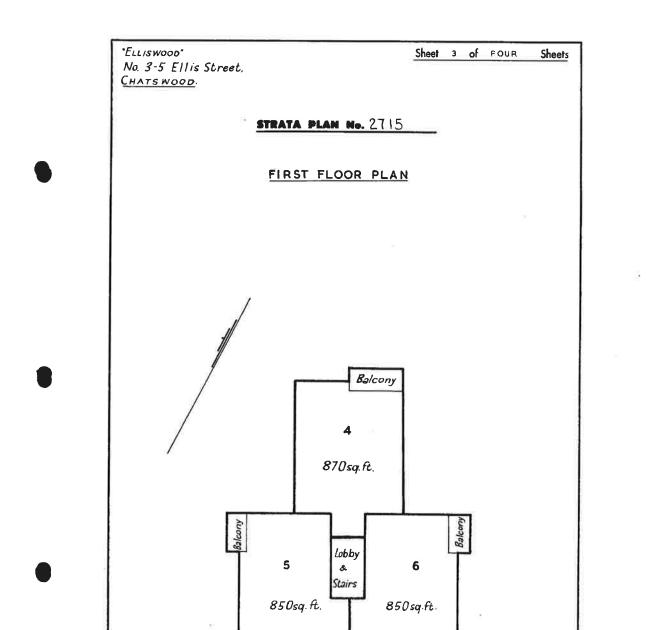
Req:R706185 /Doc:SP 0002715 P /Rev:31-Jul-2007 /Sts:SC.OK /Pgs:ALL /Prt:15-Nov-2017 15:44 /Seq:2
Ref:Chatswood /Src:M

1



÷

Surveyor's Reference: S. 67/37p. P. 166.76



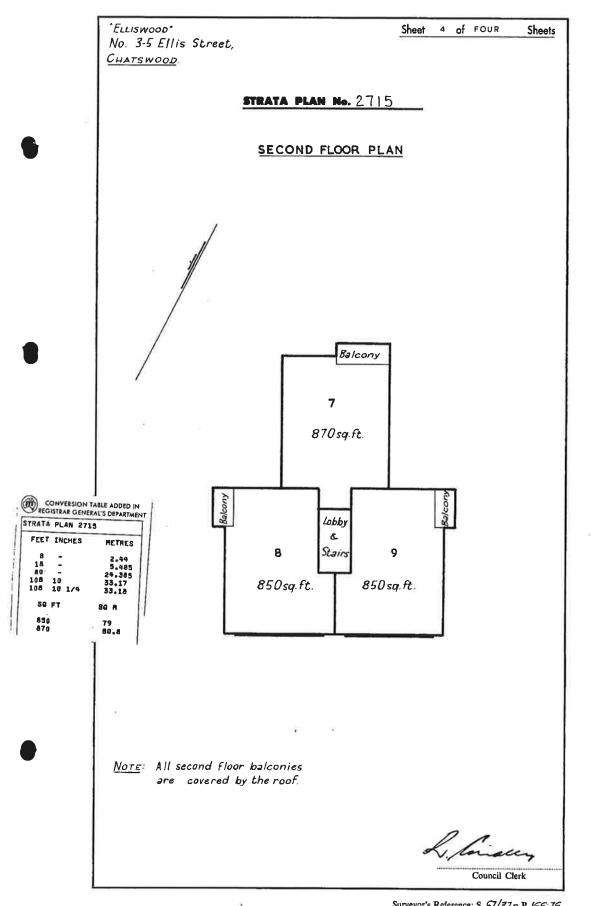
Req:R706185 /Doc:SP 0002715 P /Rev:31-Jul-2007 /Sts:SC.OK /Pgs:ALL /Prt:15-Nov-2017 15:44 /Seq:3 Ref:Chatswood /Src:M

.

Surveyor's Reference: S. 67/37p. P. 166 .76

Council Clerk

Req:R706185 /Doc:SP 0002715 P /Rev:31-Jul-2007 /Sts:SC.OK /Pgs:ALL /Prt:15-Nov-2017 15:44 /Seq:4 Ref:Chatswood /Src:M



Surveyor's Reference: S. 67/37p P. 166 76

NEW SOUTH WALES

20 21

Fol.

8508

Vol. (Page 1)

CERTIFICATE OF TITLE

REAL PROPERTY ACT, 1900



Register 215Vol. 8508 Fol. 1000 Issued 1. new See

TORRENS TITLE

I certify that The Proprietors-Strata Plan No. 2715 is the registered proprietor of an Estate in Fee Simple in the common property in the Strata Plan so numbered subject nevertheless to the exceptions, encumbrances and interests recorded hereon.

Registrar General.



ADDRESS FOR SERVICE OF NOTICES: See Strata Plan above referred to.

EXCEPTIONS ENCUMBRANCES AND INTERESTS REFERRED TO

- 1. Reservations and conditions, if any, contained in the Crown grant of the land comprised in the Strata Plan above referred to.
- 2. Easements, if any, benefiting or burdening the parcel and restrictions as to user, if any, burdening the parcel and other interests notified on the Strata Plan above referred to by virtue of the provisions of the Conveyancing (Strata Titles) Act, 1961.

SCHEDULE OF UNIT ENTITLEMENT: See Strata Plan above referred to.

Registrar General,

Thanks of by laws P109991 11-12-74 By laws 3-8 in Junice repeated, by laws 28-43 inclusive added .

CANCELLED

See new edition issued 84-1-1975

R109991 Uide 12100

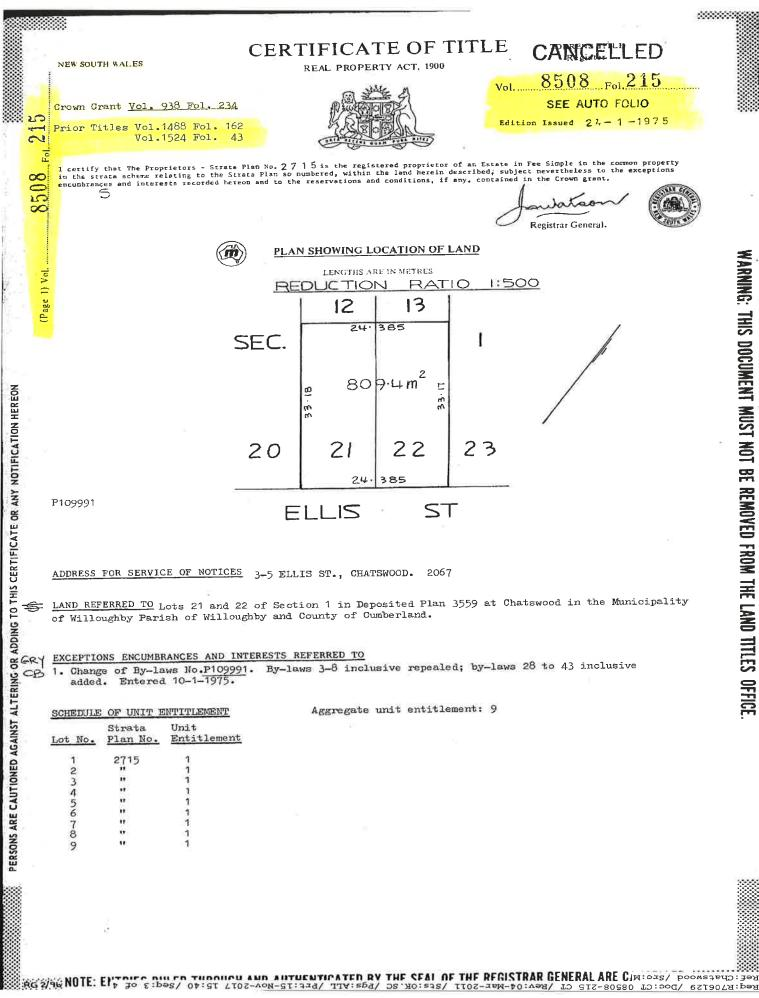
REGISTRAR GENERAL



GH AND AUTHENTICATED BY THE SE STRAR GENERAL ARE CANW:DIS/ POOMSIEUD: JOH /Rev:04-Mar-2011 /Sts:OK.SC LTOZ-AON-ST: JIA/ /hg:spa/ Req:R706129 /Dod:CT 08508-215

PERSONS ARE CAUTIONED AGAINST ALTERING OR ADDING TO THIS CERTIFICATE OR ANY NOTIFICATION HEREON

Req:R706129 /Doc:CT 08508-215 CT /Rev:04-Mar-2011 /Sts:OK.SC /Pgs:ALL /Prt:15-Nov-2017 15:40 /Seq:2 of 4 Ref:Chatswood /Src:M



(Page 2 of 2 pages)	/Prt:15-Nov-2	017 15:40 /: 8508	Fol. 21	56	-
				Cirex:	NATURE INSTRUMENT
					DATE
				Byraw 44 addecl	PARTICUL ARS
				12-1-1975	ENTERED
				Samara	Signature of Registrat General
					CANCELLATION
			TC 5730	RETTR ALL DICS & PLANS	ANTER REGN

InfoTrack An Approved LPI NSW Information Broker

Historical Information Provided Through Title

John McLaren & Co (NSW) Ph. 02 9231 4872 Fax. 02 9233 6557

LAND AND PROPERTY INFORMATION NEW SOUTH WALES - HISTORICAL SEARCH

> SEARCH DATE _____ 15/11/2017 3:39PM

FOLIO: CP/SP2715

First Title(s): VOL 938 FOL 234 Prior Title(s): VOL 8508 FOL 215

Recorded	Number	Type of Instrument	C.T. Issue
28/4/1986		TITLE AUTOMATION PROJECT	LOT RECORDED FOLIO NOT CREATED
11/7/1986		CONVERTED TO COMPUTER FOLIO	FOLIO CREATED CT NOT ISSUED
19/10/2006	AC679767	DEPARTMENTAL DEALING	
6/1/2007	AC849693	CHANGE OF ADDRESS OF ASSOCIATION/OWNERS CORPORATION	
6/1/2007	AC849694	CHANGE OF BY-LAWS	EDITION 1
18/7/2011	AG373600	DEPARTMENTAL DEALING	
17/8/2017	AM654528	DEPARTMENTAL DEALING	
6/1/2007 6/1/2007 18/7/2011	AC849693 AC849694 AG373600	CHANGE OF ADDRESS OF ASSOCIATION/OWNERS CORPORATION CHANGE OF BY-LAWS DEPARTMENTAL DEALING	EDITION 1

*** END OF SEARCH ***

Chatswood

InfoTrack an approved NSW Information Broker hereby certifies that the information contained in this document has been provided electronically by the Registrar General in accordance with Section 96B(2) of the Real Property Act 1900.

InfoTrack An Approved LPI NSW Information Broker



LAND AND PROPERTY INFORMATION NEW SOUTH WALES - TITLE SEARCH

FOLIO: CP/SP2715

SEARCH DATE	TIME	EDITION NO	DATE
15/11/2017	3:44 PM	1	6/1/2007

LAND

THE COMMON PROPERTY IN THE STRATA SCHEME BASED ON STRATA PLAN 2715 WITHIN THE PARCEL SHOWN IN THE TITLE DIAGRAM

AT CHATSWOOD LOCAL GOVERNMENT AREA WILLOUGHBY PARISH OF WILLOUGHBY COUNTY OF CUMBERLAND TITLE DIAGRAM SHEET 1 SP2715

FIRST SCHEDULE

THE OWNERS - STRATA PLAN NO. 2715

ADDRESS FOR SERVICE OF DOCUMENTS: C/- GILBEY BURGESS STRATA MANAGEMENT PO BOX 147 MANLY NSW 1655

SECOND SCHEDULE (6 NOTIFICATIONS)

1 RESERVATIONS AND CONDITIONS IN THE CROWN GRANT(S)

- 2 ATTENTION IS DIRECTED TO BY-LAWS SET OUT IN SCHEDULE 2 STRATA SCHEMES MANAGEMENT REGULATION 2016
- 3 P109991 CHANGE OF BY-LAWS
- 4 Q486736 CHANGE OF BY-LAWS
- 5 AC849694 CHANGE OF BY-LAWS
- * 6 ATTENTION IS DIRECTED TO CLAUSE 3 SCHEDULE 4 STRATA SCHEMES (FREEHOLD DEVELOPMENT) ACT 1973 REGARDING BOUNDARIES BETWEEN LOTS AND COMMON PROPERTY IN STRATA SCHEMES REGISTERED BEFORE 1-7-1974

SCHEDULE OF UNI	T ENTITLEMENT	(AGGREGATE: 9)	
STRATA PLAN 2715	5		
LOT ENT	LOT ENT	LOT ENT	LOT ENT
1 - 1	2 - 1	3 - 1	4 - 1
5 - 1	6 - 1	7 - 1	8 - 1
9 - 1			

NOTATIONS

END OF PAGE 1 - CONTINUED OVER

- 20

PRINTED ON 15/11/2017

Chatswood

LAND AND PROPERTY INFORMATION NEW SOUTH WALES - TITLE SEARCH

FOLIO: CP/SP2715

PAGE 2

*** END OF SEARCH ***

Chatswood

PRINTED ON 15/11/2017

* Any entries preceded by an asterisk do not appear on the current edition of the Certificate of Title. Warning: the information appearing under notations has not been formally recorded in the Register. InfoTrack an approved NSW Information Broker hereby certifies that the information contained in this document has been provided electronically by the Registrar General in accordance with Section 96B(2) of the Real Property Act 1900.

Appendix C

Borehole Logs – Bores 1 to 4

SURFACE LEVEL: 99.80 AHD* BORE No: 1 EASTING: NORTHING:

DIP/AZIMUTH: 90°/--

PROJECT No: 91234.00 DATE: 20/11/2017 SHEET 1 OF 1

											D	IP/	AZI	MU	IH:	90°/			SF	IEE	:1 1	O	- 1
		Description	De	egre	ering	Graphic Log		F	Roc ren	k gth		L	Fra	actu	re	Disc	ont	inuities		Sa	mplir	ig & I	In Situ Testing
RL	Depth (m)	of		Juli	onng	Log	>				n le	Water	Sp	acir (m)	ng	B - Beddin	ıg	J - Joint		Type	ere . %	RQD %	Test Results &
	()	Strata	N N H	Ň	N S B	Ū	Ex Lo	Very Low	Medic	Verv		>,	0.05		1.00	S - Shear		F - Fault	'	<u>></u>	Rec	Я° О°	Comments
	-	FILLING - Generally comprising grey, fine to medium grained sandy				\boxtimes														E			PID<1
-	0.15	silt filling, with some gravel and	11	İİ	İİ			İİ	İ	į	į		İ	İ	İİ					E			PID<1
ŀ	-	concrete up to 30mm in size, and some rootlets, moist				\mathbb{X}					i												
ŀ	- 0.4	FILLING - Generally comprising				\bigotimes					-									E			PID<1
	- 0.6	grained sand, with trace silt, humid	ļį	ij	ij			ij	ij	į	i			ļ	ii								
-	-	FILLING - Generally comprising brown clay filling, with trace				\mathbb{Z}	1				i									E			PID<1
-6	-	charcoal, with some silt, humid				\mathbb{V}	1				-								u	J ₅₀			
ľ	- 1	(possible reworked natural) CLAY - Very stiff to hard, orange	li	ij	ij	\mathbb{Z}	1	ij	ij	į	į		i	į	ii								
	-	brown clay, with some silt, M>Wp				\mathbb{V}																	pp >600
\mathbf{F}	-					\mathbb{Z}	1																
ŀ	-		li	ij	ii	\mathbb{V}		ij	ij	į	i			i	ii								
	- - 1.5-	-				\mathbb{Z}	1																
-	-	Bore discontinued at 1.5m, slow progress																					
ŀ	-		ļ	İİ	İİ			İİ	İİ	İ	İ			İ	İİ								
-86	-										i												
	-2																						
ŀ	-										-												
ŀ	-		li	ij				ij	ij	į	į			ļ									
	-																						
-	-										+												
ŀ	-		li	ij	ij			i i	ij	į	i			į	ii								
97	-										ł												
- 00	-																						
\mathbf{F}	-3		ļį	ij	ii			ii	ii	į	i			į	ii								
ŀ	-										i												
	-																						
-	-									Ì	Ì												
$\left \right $	-																						
	-																						
96	-																						
$\left \right $	-			ij						ļ													
	-4																						
[-																						
$\left \right $	-			ij						ļ	i												
$\left \right $	-																						
Ì																							
$\left \right $	-			ij						İ	i			İ									
95	-													İ									
t	-																						
	G. Hand						•																

RIG: Hand Tools

CLIENT:

PROJECT:

MPG Au Pty Ltd

LOCATION: 3 Ellis Street, Chatswood

Proposed Unit Development

DRILLER: West TYPE OF BORING: 75mm diameter hand auger

LOGGED: West

CASING: Nil

WATER OBSERVATIONS: No free groundwater observed, whilst augering

REMARKS: *Surface levels measured relative to temporary benchmark assumed RL 100.00

	SAMF	PLIN	G & IN SITU TESTING	LEG	END					
A	Auger sample	G	Gas sample	PID	Photo ionisation detector (ppm)	 		_	_	_
E	Bulk sample	Р	Piston sample	PL(A	A) Point load axial test Is(50) (MPa)					tners
E	LK Block sample	U,	Tube sample (x mm dia.)	PL(E	D) Point load diametral test Is(50) (MPa)					
C	Core drilling	Ŵ	Water sample	pp	Pocket penetrometer (kPa)			9140		
E	Disturbed sample	⊳	Water seep	S	Standard penetration test	<u>. /</u>				
E	Environmental sample	ž	Water level	V	Shear vane (kPa)		📕 Geotechnic	s I Envi	ronment	Groundwater
-										

SURFACE LEVEL: 99.80 AHD* EASTING: NORTHING:

DIP/AZIMUTH: 90°/--

BORE No: 2 PROJECT No: 91234.00 DATE: 20/11/2017 SHEET 1 OF 1

								90 /				
		Description	Degree of Weathering ≙ ≩ ≩ ፩ ፼ ፼	υ	Rock Strength		Fracture	Discontinuities		Sampli	ng &	In Situ Testing
님	Depth	of	weathering	inde po		ater	Spacing (m)	B - Bedding J - Joint	٩	e %		Test Results
$\left \right $	(m)	Strata	H M M M M M M M M M M M M M M M M M M M	ъ –	Strength High High Kerly High Ex High	<u>ا ح</u>	0.10	S - Shear F - Fault	Tvne	င်္ဂ ဂ်	RQD %	& Comments
		FILLING - Generally comprising brown sandy clay filling, with fine to medium grained sand and some							E			PID<1
	0.4	brick, plaster and gravel fragments up to 20mm in size, with some silt, _M>Wp							E			PID<1
	0.6	FILLING - Generally comprising orange brown clay filling, with some charcoal and subrounded to		\bigotimes					E			PID<1
- 66 -		subangular gravel up to 20mm in size, M>Wp (possible reworked natural)							E			PID<1
	-1 -	CLAY - Very stiff, orange brown clay, with some silt, M>Wp From 1.0m, hard								_		
	1.4								s			7,11,12 N = 23 PID<1 pp >600
	1.4-	CLAY - Hard, grey mottled red brown clay, with some silt and trace gravel, M <wp< td=""><td></td><td></td><td></td><td></td><td></td><td></td><td>E</td><td></td><td></td><td>рр >600 PID<1</td></wp<>							E			рр >600 PID<1
- 86		From 1.8m, with some rock like										
	-2	structure (residual claystone)								_		
									s			pp >600 9,14,19 N = 33
	2.45	Bore discontinued at 2.45m, limit of investigation										
	- 3											
-96- 	-4											
- 6-												

RIG: Comacchio 305

CLIENT:

PROJECT:

MPG Au Pty Ltd

LOCATION: 3 Ellis Street, Chatswood

Proposed Unit Development

DRILLER: Groundtest (L.Cooper) LOGGED: West

CASING: Nil

TYPE OF BORING: Solid flight auger

WATER OBSERVATIONS: No free groundwater observed, whilst augering

REMARKS: *Surface levels measured relative to temporary benchmark assumed RL 100.00

Γ	SAM	PLIN	G & IN SITU TESTING	LEGEND	
	A Auger sample	G	Gas sample	PID Photo ionisation detector (ppm)	
	B Bulk sample	Р	Piston sample	PL(A) Point load axial test Is(50) (MPa)	
	BLK Block sample	U,	Tube sample (x mm dia.)	PL(D) Point load diametral test (\$(50) (MPa)	
	C Core drilling	Ŵ	Water sample	pp Pocket penetrometer (kPa)	Douglas Partners
	D Disturbed sample	⊳	Water seep	S Standard penetration test	
	E Environmental sample	¥	Water level	V Shear vane (kPa)	Geotechnics Environment Groundwater
-	· ·				

SURFACE LEVEL: 99.63 AHD* EASTING:

NORTHING: DIP/AZIMUTH: 90°/-- BORE No: 3 PROJECT No: 91234.00 DATE: 20/11/2017 SHEET 1 OF 4

		Description	Degree of Weathering ﷺ ≩ ≩ ⊗ ღ ლ	. <u>0</u>	Rock Strength	Fracture	Discontinuities	Sa	mplir	ng &	In Situ Testing
님	Depth (m)	of	,	aph Log	Ex Low Very Low Medium High Ex High Ex High Ex High	Spacing (m)	B - Bedding J - Joint	e	Core Rec. %	Q.,	Test Results
	(,	Strata	FIS & W W	Ū		0.01 0.10 1.00	S - Shear F - Fault	Type	ပိ ပိ	R0%	& Comments
	-	FILLING - Generally comprising brown sandy clay filling, with fine to medium grained sand, with some gravel, concrete, brick fragments and roots, moist		X				E			PID<1 PID<1
	- 0.4 - - 0.5 - -	FILLING - Generally comprising orange brown clay filling, with some silt and trace charcoal, M>Wp						<u> </u>			PID<1
	-	CLAY - Very stiff, orange brown clay, with some silt and trace subrounded gravel up to 30mm in size, M>Wp						E	-		pp = 300-550 PID<1
	- 1 -	From 1.0m, hard							-		pp = 550 pp = 500
-								S	-		3,6,9 N = 15 PID<1
-86	- - 1.7 -										
	- - - 2 -	CLAY - Hard, grey mottled red brown clay, with some silt and ironstone gravel, M ≥ Wp (residual claystone)									
	-								-		
97	- - -							S			pp = 400-450 8,11,20 N = 31
	- 3 3.0 - - - -	COMPLETELY WEATHERED CLAYSTONE - Extremely low strength, extremely weathered, grey with iron staining claystone (soil like properties)									
- 96	- 3.5 - - -	COMPLETELY WEATHERED SILTSTONE - Extremely low strength, extremely weathered, grey siltstone, with low strength, ironstone lenses up to 50mm thick at 50mm to 200mm spacings (soil					3.84m: P, 5°, pl, ro, fe				pp = 450
	- 4	like properties)					4.11m: P, sh, pl, ro, fe				
	-			: : :				с	100	0	
95	- - -			· · ·			4.36m: P, sh, pl, ro, fe 4.45m: P, sh, pl, ro, fe				
	-						4.77m: J, sv, un, ro, fe, discontinuous				pp = 550

RIG: Comacchio 305

CLIENT:

PROJECT:

MPG Au Pty Ltd

LOCATION: 3 Ellis Street, Chatswood

Proposed Unit Development

DRILLER: Groundtest (L.Cooper) LOGGED: West

CASING: HW - 2.5m

TYPE OF BORING: Solid flight auger to 2.95m, washbore to 3.5m, then NMLC coring **WATER OBSERVATIONS:** No free groundwater observed, whilst augering, then obscured by drilling fluids **REMARKS:** *Surface levels measured relative to temporary benchmark assumed RL 100.00

	SAMP	LIN	G & IN SITU TESTING	LEG	END						
A	Auger sample	G	Gas sample	PID	Photo ionisation detector (ppm)		_		_	_	_
B	Bulk sample	Р	Piston sample		A) Point load axial test Is(50) (MPa)						rtners
B	LK Block sample	U,	Tube sample (x mm dia.)	PL(C	D) Point load diametral test Is(50) (MPa)		1.1				rtners
C	Core drilling	Ŵ	Water sample	pp	Pocket penetrometer (kPa)				,		
D	Disturbed sample	⊳	Water seep	S	Standard penetration test				· - ·		
E	Environmental sample	ž	Water level	V	Shear vane (kPa)			Geotechnics	s I Envir	onment	Groundwater
-						•					

SURFACE LEVEL: 99.63 AHD* EASTING: NORTHING:

DIP/AZIMUTH: 90°/--

BORE No: 3 PROJECT No: 91234.00 DATE: 20/11/2017 SHEET 2 OF 4

	Denth	Description	Degree of Weathering	ji L	Rock Strength	Discontinuities			-	In Situ Testing
RL	Depth (m)	of		Log	Strength Spacing (m) (m) (m) (m) (m) (m) (m) (m)	B - Bedding J - Joint	Type	c. %	RQD %	Test Results &
			MA MA MA	U	EX Low Nedin High Nedin Very Very 0.010 0.010	S - Shear F - Fault	Ļ	й ў	Ϋ́Ϋ́Ϋ́Ϋ́Ϋ́Ϋ́Ϋ́Ϋ́Ϋ́Ϋ́Ϋ́Ϋ́Ϋ́Υ	Comments
94 1 1 1 1		COMPLETELY WEATHERED SILTSTONE - Extremely low strength, extremely weathered, grey siltstone, with low strength, ironstone lenses up to 50mm thick at 50mm to 200mm spacings (soil like properties) <i>(continued)</i>				5.89m: P, sh, pl, ro, fe	С	100	0	pp = 400
-	6.05	SILTSTONE - Extremely low strength, extremely weathered,					0	100		
-	-	dark grey siltstone, with 10% interbedded fine grained sandstone (soil like properties) At 6.4m, 10mm thick low strength		· ·		6.41m: P, 5°, pl, ro, fe	С	100	0	PL(A) = 0.02
93	-	iron cemented lense								
-	-			· · · ·						pp = 550
-	- 7 -	From 7.0m, very low strength		· · · ·						
		From 8.8m, extremely low strength				7.82m: P, 10°, pl, ro	С	100	0	pp >600 PL(A) = 0.06 PL(A) = 0.06 pp >600
	- 9 - - - - - -	From 6.6m, extremely low strength				9.34m: J, 45°, pl, sm				

RIG: Comacchio 305

CLIENT:

PROJECT:

MPG Au Pty Ltd

LOCATION: 3 Ellis Street, Chatswood

Proposed Unit Development

DRILLER: Groundtest (L.Cooper) LOGGED: West

CASING: HW - 2.5m

TYPE OF BORING: Solid flight auger to 2.95m, washbore to 3.5m, then NMLC coring **WATER OBSERVATIONS:** No free groundwater observed, whilst augering, then obscured by drilling fluids **REMARKS:** *Surface levels measured relative to temporary benchmark assumed RL 100.00

	SAM	PLIN	G & IN SITU TESTING	LEG	END		
	A Auger sample	G	Gas sample	PID	Photo ionisation detector (ppm)	 	
	B Bulk sample	Р	Piston sample	PL(A	A) Point load axial test Is(50) (MPa)		Bouglas Bowhases
	BLK Block sample	U,	Tube sample (x mm dia.)	PL(E	D) Point load diametral test Is(50) (MPa)	· / .	Dollolas Partners
	C Core drilling	Ŵ	Water sample	pp	Pocket penetrometer (kPa)		Douglas Partners
	D Disturbed sample	⊳	Water seep	S	Standard penetration test	11	
	E Environmental sample	¥	Water level	V	Shear vane (kPa)		Geotechnics Environment Groundwater
L, L					· · /		

SURFACE LEVEL: 99.63 AHD* EASTING: NORTHING:

DIP/AZIMUTH: 90°/--

BORE No: 3 PROJECT No: 91234.00 DATE: 20/11/2017 SHEET 3 OF 4

		Description	Degree of Weathering	0	Rock	Fracture	Discontinuities	Sa	mplir	ng & I	n Situ Testing
RL	Depth	of	Weathering	aphic og	Very Low Nedium Medium Nedium Kery High Ex High	Spacing					Test Results
Ľ	(m)	Strata	H H W S W W F R S W	Gra	Very Low Very Low Medium High Very High Ex High	0.00 0.100 1.000 1.000	B - Bedding J - Joint S - Shear F - Fault	Type	Rec.	RQD %	& Comments
-	-	SILTSTONE - Extremely low strength, extremely weathered, dark grey siltstone, with 10% interbedded fine grained sandstone (soil like properties) <i>(continued)</i>					10.3m: J, 45°, pl, sm	с	100	0	pp = 500
	- - - - 11 - - - - - -						11.35m: J, 60°, pl, ro 11.5m: J, 5°, pl, sm				pp = 350
- 88	-	From 11.68m, very low strength					11.5m: J, 45°, pl, sm 11.73m: J, 45°, pl, sm	С	100	28	
-	- 12 - -			· · · ·							PL(A) = 0.08
87	- 12.35 - -	SILTSTONE - Low strength, fresh, dark grey siltstone		· · · · · · · · · · · · · · · · · · ·							PL(A) = 0.15
	- - - 13 -										PL(A) = 0.28 PL(D) = 0.28
	13.27 · - - -	SILTSTONE - Medium strength, fresh, dark grey siltstone					13.26m: P, sh, pl, ro				PL(A) = 0.47
	- - 14 - - - - - - -						14.07m: J, 50°-80°, cu, ro 14.23m: J, 30°, cu, ro 14.25m: J, 30°, cu, ro 14.25m: J, 30°, cu, ro 14.33m: J, 30°, pl, sm 14.4m: J, 30°, pl, ro 14.49m: J, 45°, pl, ti 14.54m: P, 5°, pl, ro 14.74m: P, 5°, pl, ro	С	100	79	PL(A) = 0.55 PL(D) = 0.52

RIG: Comacchio 305

CLIENT:

PROJECT:

MPG Au Pty Ltd

LOCATION: 3 Ellis Street, Chatswood

Proposed Unit Development

DRILLER: Groundtest (L.Cooper) LOGGED: West

CASING: HW - 2.5m

TYPE OF BORING: Solid flight auger to 2.95m, washbore to 3.5m, then NMLC coring **WATER OBSERVATIONS:** No free groundwater observed, whilst augering, then obscured by drilling fluids **REMARKS:** *Surface levels measured relative to temporary benchmark assumed RL 100.00

SAM	PLIN	G & IN SITU TESTING	LEG	END									
A Auger sample	G	Gas sample	PID	Photo ionisation detector (ppm)	 		_	_		_	_	_	
B Bulk sample	Р	Piston sample	PL(A	A) Point load axial test Is(50) (MPa)	- 1								
BLK Block sample	U,	Tube sample (x mm dia.)	PL(D) Point load diametral test Is(50) (MPa)	11				- 5				
C Core drilling	Ŵ	Water sample	pp	Pocket penetrometer (kPa)			Doug						
D Disturbed sample	⊳	Water seep	S	Standard penetration test	1	/	_						
E Environmental sample	ž	Water level	V	Shear vane (kPa)			Geotechnics		Envir	onn	nent	Groun	dwater

SURFACE LEVEL: 99.63 AHD* EASTING: NORTHING:

DIP/AZIMUTH: 90°/--

BORE No: 3 PROJECT No: 91234.00 DATE: 20/11/2017 SHEET 4 OF 4

							1				
	Dorth	Description	Degree of Weathering	ic -	Rock Strength	Fracture Spacing	Discontinuities	Sa			In Situ Testing
님	Depth (m)	of		Log	Very Low Very Low Medium High Very High Ex High Ex High	(m)	B - Bedding J - Joint	Type	ore %:	RQD %	Test Results &
	. ,		H M M M M M M M M M M M M M M M M M M M	U	Very Very Very	0.01 0.10 0.50 1.00	S - Shear F - Fault	È	U N	Ж°	Comments
	-	SILTSTONE - Medium strength, fresh, dark grey siltstone (<i>continued</i>) From 15.10m to 15.12m, extremely low strength, extremely weathered band					From 14.95m tp 15.11m, possible shear zone with joint at 30° to 60° at 10mm to 50mm spacings 15.17m: J, 80°-sv, un, sm 15.29m: J, 75°, un, ti	с	100	79	PL(A) = 0.85 PL(D) = 0.91
8	- - - - 16 -						15.92m: P, sh, pl, ro				PL(A) = 0.85 PL(D) = 0.59
83	- - - -						16.35m: J, 20°, pl, sm				
82	- - 17 - - - - -							с	100	99	PL(A) = 0.68 PL(D) = 0.36
-	- - 18 -						From 18.16m to 18.19m,				PL(A) = 0.93 PL(D) = 0.8
81	- - 18.42 -	SANDSTONE - High strength, slightly weathered dark grey fine grained sandstone		· ·			fg 18.6m: P, sh, un, ro, fe				PL(A) = 0.47 PL(A) = 1.22
	- - 18.84 - - 19 19.0	SANDSTONE - High strength, fresh, pale grey fine grained \sandstone /									PL(A) = 2.08 PL(D) = 1.7
80	-	Bore discontinued at 19.0m, limit of investigation									

RIG: Comacchio 305

CLIENT:

PROJECT:

MPG Au Pty Ltd

LOCATION: 3 Ellis Street, Chatswood

Proposed Unit Development

DRILLER: Groundtest (L.Cooper) LOGGED: West

CASING: HW - 2.5m

TYPE OF BORING:Solid flight auger to 2.95m, washbore to 3.5m, then NMLC coringWATER OBSERVATIONS:No free groundwater observed, whilst augering, then obscured by drilling fluidsREMARKS:*Surface levels measured relative to temporary benchmark assumed RL 100.00

	SAMP	LING	G & IN SITU TESTING	LEG			
A	Auger sample	G	Gas sample	PID	Photo ionisation detector (ppm)	 	
B	Bulk sample	Р	Piston sample	PL(A	A) Point load axial test Is(50) (MPa)		
B	LK Block sample	U,	Tube sample (x mm dia.)	PL(C) Point load diametral test Is(50) (MPa)	1.	Dollolas Pariners
C	Core drilling	Ŵ	Water sample	pp	Pocket penetrometer (kPa)		Douglas Partners
D	Disturbed sample	⊳	Water seep	S	Standard penetration test	12	
E	Environmental sample	Ŧ	Water level	V	Shear vane (kPa)		📕 Geotechnics Environment Groundwater

CLIENT:

PROJECT:

MPG Au Pty Ltd

LOCATION: 3 Ellis Street, Chatswood

Proposed Unit Development

SURFACE LEVEL: 100.72 AHD* BORE No: 4 EASTING: PROJECT No

NORTHING: DIP/AZIMUTH: 90°/-- BORE No: 4 PROJECT No: 91234.00 DATE: 21/11/2017 SHEET 1 OF 4

							90 /				
		Description	Degree of Weathering	<u>.0</u>	Rock Strength	Fracture	Discontinuities	Sa	mplir	ng &	In Situ Testing
님	Depth (m)	of	weathering	aph Log	Strength Jight High Aater Mater	Spacing (m)	B - Bedding J - Joint	e	е%.	۵.	Test Results
	(11)	Strata	H H W K K K K K K K K K K K K K K K K K	<u>م</u> _	Ex Low Very Low Medium Very High Ex High	0.01	S - Shear F - Fault	Type	Core Rec. %	R0%	& Comments
-	· 0.1 ·	FILLING - Generally comprising brown silty sand filling, with fine to medium grained sand and trace to some subrounded to subangular gravel, and rootlets, humid		\times				E			PID<1 PID<1
	0.45 - . 0.7 -	FILLING - Generally comprising brown, fine to medium grained sandy clay filling, with brick, steel and concrete fragments		\bigotimes				E U ₅₀			
100	-1	FILLING - Generally comprising brown clay filling, with some subrounded gravel up to 20mm in size and trace charcoal, M>Wp						E	-		pp >600 PID<1
		CLAY - Very stiff, orange brown clay, with some silt and trace subrounded gravel up to 20mm in size, M <wp From 1m, hard</wp 						s	-		5,9,11 N = 20 PID<1 pp = 550
- 66	- 1.7 - - - 2	CLAY - Hard, grey mottled red brown clay, with some silt, M <wp (rock like structure)</wp 									
98	- 3							S	-		pp >600 7,16,19 N = 35
	- 3.1 -	COMPLETELY WEATHERED SILTSTONE - Extremely low strength, extremely weathered, pale grey siltstone, with low strength ironstone lenses with low					3.3m: P, sh, pl, ro, fe				pp >600
26		strength ironstone lenses up to 20mm thick at 20mm to 500mm spacings (soil like properties)					3.5m: P, sh, pl, ro, fe 3.6m: P, sh, pl, ro, fe				pp = 550
	-4	From 4.2m, very low strength				i il i i il j i il j i il j i il j i il j i il j i il j i il j i il j i il j i il j i il j i il j i il j i il j i il j i il j i il j i il j i il j i il j i il j i il j i il j i il j i il j i il j i il j i il j i il j i il j i il j i il j i il j i il j i il j i il j i il j i il j i il j i il j i il j i il j i il j i il j i il j i il j i il j i il j i il j i il j i il j i il j i il j i il j i il j i il j i il j i il j i il j i il j i il j i il j i il j i il j i il j i il j i il j i il j i il j i il j i il j i il j i il j i il j i il j i il j i il j i il j i il j i il j i il j i il j i il j i il j i il j i il j i il j i il j i il j i il j i il j i il j i il j i il j i il j i il j i il j i il j i il j i il j i il j i il i il j i il i il i il i il i il i il i il i il i il i il i il i il i il i il i il i il i il i il i il i il i il i il i il i il i il i il i il i il i il i il i il i il i il i il i il i il i il i il i il i il i il i il i il i il i il i il i il i il i il i il i il i il i il i il i il i il i il i il i il i il i il i il i il i il i il i il i il i il i il i il i il i il i il i il i il i il i il i il i il i il i il i il i il i il i il i il i il i il i il i il i il i il i il i il i il i il i il i il i il i il i il i il i il i il i il i il i il i il i il i il i il i il i i i	4.2m: J, 80°-sv, un, ro, fe	С	100	0	pp = 550
- 96	- - - 5.0										pp >600 PL(A) = 0.1

 RIG:
 Comacchio 305
 DRILLER:
 Groundtest (L.Cooper)
 LOGGED:
 West

 TYPE OF BORING:
 Solid flight auger to 3.10m, then NMLC coring

CASING: HW to 2.5m

WATER OBSERVATIONS: No free groundwater observed, whilst augering, the obscured by drilling fluids, 8.45m (12.12.17) **REMARKS:** *Surface levels measured relative to temporary benchmark assumed RL 100.00

SAMPLING & IN SITU TESTING LEGEND A Auger sample Gas sample Pliston sample B Bulk sample Piston sample Pliston sample C Core drilling W Water sample PL(A) Point load atial test Is(50) (MPa) D Disturbed sample P Water seep Sandard penetrometer (kPa) E Environmental sample Water level V Shear vane (kPa)

CLIENT:

PROJECT:

MPG Au Pty Ltd

LOCATION: 3 Ellis Street, Chatswood

Proposed Unit Development

SURFACE LEVEL: 100.72 AHD* BORE No: 4 EASTING: PROJECT No NORTHING: DATE: 21/11

DIP/AZIMUTH: 90°/--

BORE No: 4 PROJECT No: 91234.00 DATE: 21/11/2017 SHEET 2 OF 4

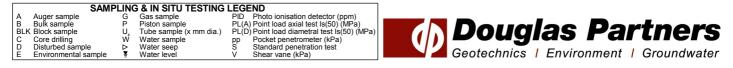
							90 /			- 01	•
	D (1)	Description	Degree of Weathering	ic	Rock Strength ត្រ	Fracture	Discontinuities				n Situ Testing
RL	Depth (m)	of Strata	Degree of Weathering ﷺ ∯ ≩ ፩ ፼ 땵	Graph	Very High Very High Very High Kery High Ex High	Spacing (m) 500,000 100,0000 100,00000000	B - Bedding J - Joint S - Shear F - Fault	Type	Core Rec. %	RQD %	Test Results & Comments
		SILTSTONE - Very low strength, extremely weathered, grey with orange brown iron staining siltstone, with 10% interbedded fine grained sandstone						с	100	0	pp >600
	- 6										PL(A) = 0.05
94							6.51m: J, 20°, pl, ro, fe				pp >600 PL(A) = 0.08 PL(D) = 0.05
	- 7	From 6.90m to 7.75m, extremely low strength					6.77m: J, 20°, pl, ro, fe 6.87m: J, sh, un, ro 7.06m: P, sh, pl, ro, fe	с	94	85	pp = 450
							7.41m: P, 5°, pl, ro, fe 7.46m: P, sh, pl, ro, fe 7.51m: J, 30°, pl, ro, fe				pp >550 pp >600 PL(A) = 0.06
	- 8 8.25 8.4	CORE LOSS - 0.15m SILTSTONE - Very low strength,					8.05m: P, sh, pl, ro, fe 8.15m: P, sh, pl, ro 8.25m: CORE LOSS: 150mm From 8.40m to 8.55m, fg				
92		extremely weathered grey siltstone with 10% fine grained sandstone		· · · · · · · · _ / \cdot _ / / \cdot _ / \cdot _ / \cdot _ / \cdot _ / \cdot _ / \cdot / \cdot			From 8.75m to 8.80m, fg 8.85m: J, 80°, pl, ro				PL(A) = 0.08
	- 9 9.05	SILTSTONE - Low strength, fresh, dark grey siltstone, with 10% interbedded fine grained sandstone		·			9.05m: J, 80°, pl, ro	с	100	85	PL(A) = 0.15
				: : : :			9.35m: J, 30°, pl, ro 9.55m: J, 70°, pl, ro ₂ 9.75m: J, 60°, pl, ro				
							9.8m: J, 30°, pl, ro				PL(A) = 0.12

 RIG:
 Comacchio 305
 DRILLER:
 Groundtest (L.Cooper)
 LOGGED:
 West

 TYPE OF BORING:
 Solid flight auger to 3.10m, then NMLC coring

CASING: HW to 2.5m

WATER OBSERVATIONS: No free groundwater observed, whilst augering, the obscured by drilling fluids, 8.45m (12.12.17) **REMARKS:** *Surface levels measured relative to temporary benchmark assumed RL 100.00



CLIENT:

PROJECT:

MPG Au Pty Ltd

LOCATION: 3 Ellis Street, Chatswood

Proposed Unit Development

SURFACE LEVEL:100.72 AHD*BORE No: 4EASTING:PROJECT NoNORTHING:DATE:21/11

DIP/AZIMUTH: 90°/--

BORE No: 4 PROJECT No: 91234.00 DATE: 21/11/2017 SHEET 3 OF 4

							90 / ·	_			
		Description	Degree of Weathering ﷺ ≩ ≩ ≶ ഇ ഇ	i iei	Rock Strength	Fracture	Discontinuities				In Situ Testing
Я	Depth (m)	of		Log	Very Low Very Low High Wedium Very High Ex High	Spacing (m)	B - Bedding J - Joint	Type	See 2	RQD %	Test Results &
			E S W H E	0	Ex Low Very Very Very	0.01 0.05 0.10 1.00	S - Shear F - Fault	F	ŭğ	Ϋ́ς	Comments
		SILTSTONE - Low strength, fresh, dark grey siltstone, with 10% interbedded fine grained sandstone (continued) SILTSTONE - Medium strength,					11.05m: J, 40°, pl, ro	С	100	85	PL(A) = 0.15 PL(A) = 0.13
		fresh, dark grey siltstone									
- 8	- 12 -	From 11.93m to 12.01m, extremely low strength, extremely weathered band					11.75m: J, 30°, pl, ro 11.8m: J, 30°, pl, ro 11.93m: J, 50°, pl, sm From 12.22m to 12.28m,				
				<u> </u>			fg				
											PL(A) = 0.48
	- 13 						12.87m: J, 30°, pl, ro 12.89m: J, 40°, pl, ro 13.13m: P, 5°, pl, ro 13.24m: J, 20°, pl, ro 13.27m: J, 20°, pl, ro 13.31m: J, 20°, pl, ro	с	100	94	PL(A) = 0.74 PL(A) = 0.97
	- - - - 14						13.51m: J, 10°, pl, ro 13.61m: J, 20°, pl, ro 14.05m: J, 30°, pl, ro				PI (A) = 0.72
86							- ι τ .υσιπ. υ, συ , μ, ιυ	с	100	98	PL(A) = 0.72
	-			· ·							

 RIG:
 Comacchio 305
 DRILLER:
 Groundtest (L.Cooper)
 LOGGED:
 West

 TYPE OF BORING:
 Solid flight auger to 3.10m, then NMLC coring

CASING: HW to 2.5m

WATER OBSERVATIONS: No free groundwater observed, whilst augering, the obscured by drilling fluids, 8.45m (12.12.17) **REMARKS:** *Surface levels measured relative to temporary benchmark assumed RL 100.00

SAMPLING & IN SITU TESTING LEGEND A Auger sample G Gas sample Pliston sample B Bulk sample Piston sample (x mm dia.) PL(A) Point load axial test Is(50) (MPa) BLK Block sample U, Tube sample (x mm dia.) PL(D) Point load axial test Is(50) (MPa) C Core drilling W Water sample (x mm dia.) PL(D) Point load diametral test Is(50) (MPa) D Disturbed sample P Water seep S Standard penetrometer (kPa) E Environmental sample Water level V Shear vane (kPa)

SURFACE LEVEL: 100.72 AHD* BORE No: 4 EASTING: NORTHING:

DIP/AZIMUTH: 90°/--

PROJECT No: 91234.00 DATE: 21/11/2017 SHEET 4 OF 4

					Dook						
	Depth	Description	Weathering	a hic	Rock Strength	Fracture Spacing	Discontinuities	Sa	mplir	ng & l	n Situ Testing
묍	(m)	of Strata	Degree of Weathering ≞ ≩ ≩ ≶ ፼ ፼	Grap	Ktrendt Very High Kery High Kery High Kery High Kery High Kery High Kery High Kery High Kery High Kery	(m)	B - Bedding J - Joint S - Shear F - Fault	Type	Core Rec. %	RQD %	Test Results
85	- - - - -	SILTSTONE - Medium strength, fresh, dark grey siltstone (continued)					15.42m: J, sv, un, ro, discontinuous				Comments PL(A) = 1.06 PL(D) = 0.9
-	- - 16 - -						16.08m: J, 15°, pl, ro	С	100	98	PL(A) = 0.93 PL(D) = 0.63
	- - - - - 17						16.53m: J, 20°, pl, ro 16.6m: J, 20°, stepped, ro				
	-										PL(A) = 0.81 PL(D) = 0.9
	- 17.3 - - - - - - - - - - - - - - - - - - -	Bore discontinued at 17.3m, limit of investigation									
81	- - - - - - - - - -										

RIG: Comacchio 305

DRILLER: Groundtest (L.Cooper) LOGGED: West

CASING: HW to 2.5m

WATER OBSERVATIONS: No free groundwater observed, whilst augering, the obscured by drilling fluids, 8.45m (12.12.17) REMARKS: *Surface levels measured relative to temporary benchmark assumed RL 100.00

	SAMPLING	& IN SITU	TESTING	LEGE	ND
a cromple		Cooloomalo		סוס	Dha

TYPE OF BORING: Solid flight auger to 3.10m, then NMLC coring


MPG Au Pty Ltd

LOCATION: 3 Ellis Street, Chatswood

Proposed Unit Development

CLIENT:

PROJECT:



Appendix D

Laboratory Report Sheets Chain of Custody – field sheets Chain of Custody – dispatch sheets Quality Assurance / Quality Control for Soil Sampling



Envirolab Services Pty Ltd ABN 37 112 535 645 12 Ashley St Chatswood NSW 2067 ph 02 9910 6200 fax 02 9910 6201 customerservice@envirolab.com.au www.envirolab.com.au

CERTIFICATE OF ANALYSIS 180606

Client Details	
Client	Douglas Partners Newcastle
Attention	Michael Gawn
Address	Box 324 Hunter Region Mail Centre, Newcastle, NSW, 2310

Sample Details	
Your Reference	91234, Chatswood
Number of Samples	12 Soil
Date samples received	24/11/2017
Date completed instructions received	24/11/2017

Analysis Details

Please refer to the following pages for results, methodology summary and quality control data.

Samples were analysed as received from the client. Results relate specifically to the samples as received.

Results are reported on a dry weight basis for solids and on an as received basis for other matrices.

Please refer to the last page of this report for any comments relating to the results.

Report Details

 Date results requested by
 01/12/2017

 Date of Issue
 29/11/2017

 NATA Accreditation Number 2901. This document shall not be reproduced except in full.

 Accredited for compliance with ISO/IEC 17025 - Testing. Tests not covered by NATA are denoted with *

Asbestos Approved By

Long Pham, Team Leader, Metals Paul Ching, Senior Analyst

Steven Luong, Senior Chemist

Priya Samarawickrama, Senior Chemist

Analysed by Asbestos Approved Identifier: Matt Tang Authorised by Asbestos Approved Signatory: Paul Ching **Results Approved By** Dragana Tomas, Senior Chemist Jeremy Faircloth, Organics Supervisor Authorised By

David Springer, General Manager



vTRH(C6-C10)/BTEXN in Soil Our Reference		180606-1	180606-2	180606-3	180606-4	180606-5
Your Reference	UNITS	BH1/0.2	BH1/0.45	BH2/0.1	BH2/0.5	BH2/0.7
Date Sampled		20/11/2017	20/11/2017	20/11/2017	20/11/2017	20/11/2017
Type of sample		Soil	Soil	Soil	Soil	Soil
Date extracted	-	27/11/2017	27/11/2017	27/11/2017	27/11/2017	27/11/2017
Date analysed	-	29/11/2017	29/11/2017	29/11/2017	29/11/2017	29/11/2017
TRH C ₆ - C ₉	mg/kg	<25	<25	<25	<25	<25
TRH C ₆ - C ₁₀	mg/kg	<25	<25	<25	<25	<25
vTPH C ₆ - C ₁₀ less BTEX (F1)	mg/kg	<25	<25	<25	<25	<25
Benzene	mg/kg	<0.2	<0.2	<0.2	<0.2	<0.2
Toluene	mg/kg	<0.5	<0.5	<0.5	<0.5	<0.5
Ethylbenzene	mg/kg	<1	<1	<1	<1	<1
m+p-xylene	mg/kg	<2	<2	<2	<2	<2
o-Xylene	mg/kg	<1	<1	<1	<1	<1
naphthalene	mg/kg	<1	<1	<1	<1	<1
Total +ve Xylenes	mg/kg	<1	<1	<1	<1	<1
Surrogate aaa-Trifluorotoluene	%	101	90	96	90	94
vTRH(C6-C10)/BTEXN in Soil						
Our Reference		180606-6	180606-7	180606-8	180606-9	180606-10
Your Reference	UNITS	BH3/0.05	BH3/0.8	BH4/0.3	BH4/0.5	D3
Date Sampled		20/11/2017	20/11/2017	21/11/2017	21/11/2017	21/11/2017
Type of sample		Soil	Soil	Soil	Soil	Soil
Date extracted	-	27/11/2017	27/11/2017	27/11/2017	27/11/2017	27/11/2017
Date analysed	-	29/11/2017	29/11/2017	29/11/2017	29/11/2017	29/11/2017
TRH C ₆ - C ₉	mg/kg	<25	<25	<25	<25	<25
TRH C ₆ - C ₁₀	mg/kg	<25	<25	<25	<25	<25
vTPH C ₆ - C ₁₀ less BTEX (F1)	mg/kg	<25	<25	<25	<25	<25
Benzene	mg/kg	<0.2	<0.2	<0.2	<0.2	<0.2
Toluene	mg/kg	<0.5	<0.5	<0.5	<0.5	<0.5
Ethylbenzene	mg/kg	<1	<1	<1	<1	<1
m+p-xylene	mg/kg	<2	<2	<2	<2	<2
o-Xylene	mg/kg	<1	<1	<1	<1	<1

<1

<1

93

<1

<1

97

<1

<1

93

<1

<1

97

mg/kg

mg/kg

%

naphthalene

Total +ve Xylenes

Surrogate aaa-Trifluorotoluene

<1

<1

94

svTRH (C10-C40) in Soil						
Our Reference		180606-1	180606-2	180606-3	180606-4	180606-5
Your Reference	UNITS	BH1/0.2	BH1/0.45	BH2/0.1	BH2/0.5	BH2/0.7
Date Sampled		20/11/2017	20/11/2017	20/11/2017	20/11/2017	20/11/2017
Type of sample		Soil	Soil	Soil	Soil	Soil
Date extracted	-	27/11/2017	27/11/2017	27/11/2017	27/11/2017	27/11/2017
Date analysed	-	28/11/2017	28/11/2017	28/11/2017	28/11/2017	28/11/2017
TRH C ₁₀ - C ₁₄	mg/kg	<50	<50	<50	<50	<50
TRH C ₁₅ - C ₂₈	mg/kg	<100	<100	<100	<100	<100
TRH C ₂₉ - C ₃₆	mg/kg	<100	<100	<100	<100	<100
TRH >C10-C16	mg/kg	<50	<50	<50	<50	<50
TRH >C10 - C16 less Naphthalene (F2)	mg/kg	<50	<50	<50	<50	<50
TRH >C ₁₆ -C ₃₄	mg/kg	<100	<100	<100	<100	<100
TRH >C ₃₄ -C ₄₀	mg/kg	<100	<100	<100	<100	<100
Total +ve TRH (>C10-C40)	mg/kg	<50	<50	<50	<50	<50
Surrogate o-Terphenyl	%	81	77	79	78	77

svTRH (C10-C40) in Soil						
Our Reference		180606-6	180606-7	180606-8	180606-9	180606-10
Your Reference	UNITS	BH3/0.05	BH3/0.8	BH4/0.3	BH4/0.5	D3
Date Sampled		20/11/2017	20/11/2017	21/11/2017	21/11/2017	21/11/2017
Type of sample		Soil	Soil	Soil	Soil	Soil
Date extracted	-	27/11/2017	27/11/2017	27/11/2017	27/11/2017	27/11/2017
Date analysed	-	28/11/2017	28/11/2017	28/11/2017	28/11/2017	28/11/2017
TRH C10 - C14	mg/kg	<50	<50	<50	<50	<50
TRH C15 - C28	mg/kg	<100	<100	<100	<100	<100
TRH C ₂₉ - C ₃₆	mg/kg	<100	<100	<100	<100	<100
TRH >C ₁₀ -C ₁₆	mg/kg	<50	<50	<50	<50	<50
TRH >C ₁₀ - C ₁₆ less Naphthalene (F2)	mg/kg	<50	<50	<50	<50	<50
TRH >C ₁₆ -C ₃₄	mg/kg	<100	<100	<100	<100	<100
TRH >C34 -C40	mg/kg	<100	<100	<100	<100	<100
Total +ve TRH (>C10-C40)	mg/kg	<50	<50	<50	<50	<50
Surrogate o-Terphenyl	%	78	78	76	76	76

PAHs in Soil						
Our Reference		180606-1	180606-2	180606-3	180606-4	180606-5
Your Reference	UNITS	BH1/0.2	BH1/0.45	BH2/0.1	BH2/0.5	BH2/0.7
Date Sampled		20/11/2017	20/11/2017	20/11/2017	20/11/2017	20/11/2017
Type of sample		Soil	Soil	Soil	Soil	Soil
Date extracted	-	27/11/2017	27/11/2017	27/11/2017	27/11/2017	27/11/2017
Date analysed	-	28/11/2017	28/11/2017	28/11/2017	28/11/2017	28/11/2017
Naphthalene	mg/kg	<0.1	<0.1	<0.1	<0.1	<0.1
Acenaphthylene	mg/kg	<0.1	<0.1	<0.1	<0.1	<0.1
Acenaphthene	mg/kg	<0.1	<0.1	<0.1	<0.1	<0.1
Fluorene	mg/kg	<0.1	<0.1	<0.1	<0.1	<0.1
Phenanthrene	mg/kg	<0.1	0.4	<0.1	<0.1	<0.1
Anthracene	mg/kg	<0.1	0.1	<0.1	<0.1	<0.1
Fluoranthene	mg/kg	0.2	0.6	0.1	<0.1	<0.1
Pyrene	mg/kg	0.2	0.6	0.1	<0.1	<0.1
Benzo(a)anthracene	mg/kg	<0.1	0.3	<0.1	<0.1	<0.1
Chrysene	mg/kg	<0.1	0.3	<0.1	<0.1	<0.1
Benzo(b,j+k)fluoranthene	mg/kg	<0.2	0.6	<0.2	<0.2	<0.2
Benzo(a)pyrene	mg/kg	0.06	0.4	0.05	<0.05	<0.05
Indeno(1,2,3-c,d)pyrene	mg/kg	<0.1	0.2	<0.1	<0.1	<0.1
Dibenzo(a,h)anthracene	mg/kg	<0.1	<0.1	<0.1	<0.1	<0.1
Benzo(g,h,i)perylene	mg/kg	<0.1	0.3	<0.1	<0.1	<0.1
Total +ve PAH's	mg/kg	0.4	3.8	0.3	<0.05	<0.05
Benzo(a)pyrene TEQ calc (zero)	mg/kg	<0.5	0.5	<0.5	<0.5	<0.5
Benzo(a)pyrene TEQ calc(half)	mg/kg	<0.5	0.5	<0.5	<0.5	<0.5
Benzo(a)pyrene TEQ calc(PQL)	mg/kg	<0.5	0.5	<0.5	<0.5	<0.5
Surrogate p-Terphenyl-d14	%	91	100	100	105	107

PAHs in Soil						
Our Reference		180606-6	180606-7	180606-8	180606-9	180606-10
Your Reference	UNITS	BH3/0.05	BH3/0.8	BH4/0.3	BH4/0.5	D3
Date Sampled		20/11/2017	20/11/2017	21/11/2017	21/11/2017	21/11/2017
Type of sample		Soil	Soil	Soil	Soil	Soil
Date extracted	-	27/11/2017	27/11/2017	27/11/2017	27/11/2017	27/11/2017
Date analysed	-	28/11/2017	28/11/2017	28/11/2017	28/11/2017	28/11/2017
Naphthalene	mg/kg	<0.1	<0.1	<0.1	<0.1	<0.1
Acenaphthylene	mg/kg	0.1	<0.1	<0.1	<0.1	<0.1
Acenaphthene	mg/kg	<0.1	<0.1	<0.1	<0.1	<0.1
Fluorene	mg/kg	<0.1	<0.1	<0.1	<0.1	<0.1
Phenanthrene	mg/kg	0.7	<0.1	<0.1	<0.1	0.1
Anthracene	mg/kg	0.3	<0.1	<0.1	<0.1	<0.1
Fluoranthene	mg/kg	1.3	<0.1	0.1	<0.1	0.3
Pyrene	mg/kg	1.3	<0.1	0.1	<0.1	0.3
Benzo(a)anthracene	mg/kg	0.6	<0.1	<0.1	<0.1	0.2
Chrysene	mg/kg	0.6	<0.1	<0.1	<0.1	0.2
Benzo(b,j+k)fluoranthene	mg/kg	0.9	<0.2	<0.2	<0.2	0.3
Benzo(a)pyrene	mg/kg	0.60	<0.05	0.06	<0.05	0.1
Indeno(1,2,3-c,d)pyrene	mg/kg	0.2	<0.1	<0.1	<0.1	<0.1
Dibenzo(a,h)anthracene	mg/kg	<0.1	<0.1	<0.1	<0.1	<0.1
Benzo(g,h,i)perylene	mg/kg	0.3	<0.1	<0.1	<0.1	<0.1
Total +ve PAH's	mg/kg	7.0	<0.05	0.3	<0.05	1.4
Benzo(a)pyrene TEQ calc (zero)	mg/kg	0.7	<0.5	<0.5	<0.5	<0.5
Benzo(a)pyrene TEQ calc(half)	mg/kg	0.7	<0.5	<0.5	<0.5	<0.5
Benzo(a)pyrene TEQ calc(PQL)	mg/kg	0.7	<0.5	<0.5	<0.5	<0.5
Surrogate p-Terphenyl-d14	%	91	99	97	103	98

Organochlorine Pesticides in soil						
Our Reference		180606-1	180606-2	180606-3	180606-4	180606-5
Your Reference	UNITS	BH1/0.2	BH1/0.45	BH2/0.1	BH2/0.5	BH2/0.7
Date Sampled		20/11/2017	20/11/2017	20/11/2017	20/11/2017	20/11/2017
Type of sample		Soil	Soil	Soil	Soil	Soil
Date extracted	-	27/11/2017	27/11/2017	27/11/2017	27/11/2017	27/11/2017
Date analysed	-	28/11/2017	28/11/2017	28/11/2017	28/11/2017	28/11/2017
НСВ	mg/kg	<0.1	<0.1	<0.1	<0.1	<0.1
alpha-BHC	mg/kg	<0.1	<0.1	<0.1	<0.1	<0.1
gamma-BHC	mg/kg	<0.1	<0.1	<0.1	<0.1	<0.1
beta-BHC	mg/kg	<0.1	<0.1	<0.1	<0.1	<0.1
Heptachlor	mg/kg	<0.1	<0.1	<0.1	<0.1	<0.1
delta-BHC	mg/kg	<0.1	<0.1	<0.1	<0.1	<0.1
Aldrin	mg/kg	<0.1	<0.1	<0.1	<0.1	<0.1
Heptachlor Epoxide	mg/kg	<0.1	<0.1	<0.1	<0.1	<0.1
gamma-Chlordane	mg/kg	<0.1	<0.1	<0.1	<0.1	<0.1
alpha-chlordane	mg/kg	<0.1	<0.1	<0.1	<0.1	<0.1
Endosulfan I	mg/kg	<0.1	<0.1	<0.1	<0.1	<0.1
pp-DDE	mg/kg	<0.1	<0.1	<0.1	<0.1	<0.1
Dieldrin	mg/kg	<0.1	<0.1	<0.1	<0.1	<0.1
Endrin	mg/kg	<0.1	<0.1	<0.1	<0.1	<0.1
pp-DDD	mg/kg	<0.1	<0.1	<0.1	<0.1	<0.1
Endosulfan II	mg/kg	<0.1	<0.1	<0.1	<0.1	<0.1
pp-DDT	mg/kg	<0.1	<0.1	<0.1	<0.1	<0.1
Endrin Aldehyde	mg/kg	<0.1	<0.1	<0.1	<0.1	<0.1
Endosulfan Sulphate	mg/kg	<0.1	<0.1	<0.1	<0.1	<0.1
Methoxychlor	mg/kg	<0.1	<0.1	<0.1	<0.1	<0.1
Total +ve DDT+DDD+DDE	mg/kg	<0.1	<0.1	<0.1	<0.1	<0.1
Surrogate TCMX	%	79	76	77	78	78

Organochlorine Pesticides in soil						
Our Reference		180606-6	180606-7	180606-8	180606-9	180606-10
Your Reference	UNITS	BH3/0.05	BH3/0.8	BH4/0.3	BH4/0.5	D3
Date Sampled		20/11/2017	20/11/2017	21/11/2017	21/11/2017	21/11/2017
Type of sample		Soil	Soil	Soil	Soil	Soil
Date extracted	-	27/11/2017	27/11/2017	27/11/2017	27/11/2017	27/11/2017
Date analysed	-	28/11/2017	28/11/2017	28/11/2017	28/11/2017	28/11/2017
НСВ	mg/kg	<0.1	<0.1	<0.1	<0.1	<0.1
alpha-BHC	mg/kg	<0.1	<0.1	<0.1	<0.1	<0.1
gamma-BHC	mg/kg	<0.1	<0.1	<0.1	<0.1	<0.1
beta-BHC	mg/kg	<0.1	<0.1	<0.1	<0.1	<0.1
Heptachlor	mg/kg	<0.1	<0.1	<0.1	<0.1	<0.1
delta-BHC	mg/kg	<0.1	<0.1	<0.1	<0.1	<0.1
Aldrin	mg/kg	<0.1	<0.1	<0.1	<0.1	<0.1
Heptachlor Epoxide	mg/kg	<0.1	<0.1	<0.1	<0.1	<0.1
gamma-Chlordane	mg/kg	<0.1	<0.1	<0.1	<0.1	<0.1
alpha-chlordane	mg/kg	<0.1	<0.1	<0.1	<0.1	<0.1
Endosulfan I	mg/kg	<0.1	<0.1	<0.1	<0.1	<0.1
pp-DDE	mg/kg	<0.1	<0.1	<0.1	<0.1	<0.1
Dieldrin	mg/kg	<0.1	<0.1	<0.1	<0.1	<0.1
Endrin	mg/kg	<0.1	<0.1	<0.1	<0.1	<0.1
pp-DDD	mg/kg	<0.1	<0.1	<0.1	<0.1	<0.1
Endosulfan II	mg/kg	<0.1	<0.1	<0.1	<0.1	<0.1
pp-DDT	mg/kg	<0.1	<0.1	<0.1	<0.1	<0.1
Endrin Aldehyde	mg/kg	<0.1	<0.1	<0.1	<0.1	<0.1
Endosulfan Sulphate	mg/kg	<0.1	<0.1	<0.1	<0.1	<0.1
Methoxychlor	mg/kg	<0.1	<0.1	<0.1	<0.1	<0.1
Total +ve DDT+DDD+DDE	mg/kg	<0.1	<0.1	<0.1	<0.1	<0.1
Surrogate TCMX	%	77	78	76	81	78

Organophosphorus Pesticides						
Our Reference		180606-1	180606-2	180606-3	180606-4	180606-5
Your Reference	UNITS	BH1/0.2	BH1/0.45	BH2/0.1	BH2/0.5	BH2/0.7
Date Sampled		20/11/2017	20/11/2017	20/11/2017	20/11/2017	20/11/2017
Type of sample		Soil	Soil	Soil	Soil	Soil
Date extracted	-	27/11/2017	27/11/2017	27/11/2017	27/11/2017	27/11/2017
Date analysed	-	28/11/2017	28/11/2017	28/11/2017	28/11/2017	28/11/2017
Azinphos-methyl (Guthion)	mg/kg	<0.1	<0.1	<0.1	<0.1	<0.1
Bromophos-ethyl	mg/kg	<0.1	<0.1	<0.1	<0.1	<0.1
Chlorpyriphos	mg/kg	<0.1	<0.1	<0.1	<0.1	<0.1
Chlorpyriphos-methyl	mg/kg	<0.1	<0.1	<0.1	<0.1	<0.1
Diazinon	mg/kg	<0.1	<0.1	<0.1	<0.1	<0.1
Dichlorvos	mg/kg	<0.1	<0.1	<0.1	<0.1	<0.1
Dimethoate	mg/kg	<0.1	<0.1	<0.1	<0.1	<0.1
Ethion	mg/kg	<0.1	<0.1	<0.1	<0.1	<0.1
Fenitrothion	mg/kg	<0.1	<0.1	<0.1	<0.1	<0.1
Malathion	mg/kg	<0.1	<0.1	<0.1	<0.1	<0.1
Parathion	mg/kg	<0.1	<0.1	<0.1	<0.1	<0.1
Ronnel	mg/kg	<0.1	<0.1	<0.1	<0.1	<0.1
Surrogate TCMX	%	79	76	77	78	78

Organophosphorus Pesticides						
Our Reference		180606-6	180606-7	180606-8	180606-9	180606-10
Your Reference	UNITS	BH3/0.05	BH3/0.8	BH4/0.3	BH4/0.5	D3
Date Sampled		20/11/2017	20/11/2017	21/11/2017	21/11/2017	21/11/2017
Type of sample		Soil	Soil	Soil	Soil	Soil
Date extracted	-	27/11/2017	27/11/2017	27/11/2017	27/11/2017	27/11/2017
Date analysed	-	28/11/2017	28/11/2017	28/11/2017	28/11/2017	28/11/2017
Azinphos-methyl (Guthion)	mg/kg	<0.1	<0.1	<0.1	<0.1	<0.1
Bromophos-ethyl	mg/kg	<0.1	<0.1	<0.1	<0.1	<0.1
Chlorpyriphos	mg/kg	<0.1	<0.1	<0.1	<0.1	<0.1
Chlorpyriphos-methyl	mg/kg	<0.1	<0.1	<0.1	<0.1	<0.1
Diazinon	mg/kg	<0.1	<0.1	<0.1	<0.1	<0.1
Dichlorvos	mg/kg	<0.1	<0.1	<0.1	<0.1	<0.1
Dimethoate	mg/kg	<0.1	<0.1	<0.1	<0.1	<0.1
Ethion	mg/kg	<0.1	<0.1	<0.1	<0.1	<0.1
Fenitrothion	mg/kg	<0.1	<0.1	<0.1	<0.1	<0.1
Malathion	mg/kg	<0.1	<0.1	<0.1	<0.1	<0.1
Parathion	mg/kg	<0.1	<0.1	<0.1	<0.1	<0.1
Ronnel	mg/kg	<0.1	<0.1	<0.1	<0.1	<0.1
Surrogate TCMX	%	77	78	76	81	78

PCBs in Soil						
Our Reference		180606-1	180606-2	180606-3	180606-4	180606-5
Your Reference	UNITS	BH1/0.2	BH1/0.45	BH2/0.1	BH2/0.5	BH2/0.7
Date Sampled		20/11/2017	20/11/2017	20/11/2017	20/11/2017	20/11/2017
Type of sample		Soil	Soil	Soil	Soil	Soil
Date extracted	-	27/11/2017	27/11/2017	27/11/2017	27/11/2017	27/11/2017
Date analysed	-	28/11/2017	28/11/2017	28/11/2017	28/11/2017	28/11/2017
Aroclor 1016	mg/kg	<0.1	<0.1	<0.1	<0.1	<0.1
Aroclor 1221	mg/kg	<0.1	<0.1	<0.1	<0.1	<0.1
Aroclor 1232	mg/kg	<0.1	<0.1	<0.1	<0.1	<0.1
Aroclor 1242	mg/kg	<0.1	<0.1	<0.1	<0.1	<0.1
Aroclor 1248	mg/kg	<0.1	<0.1	<0.1	<0.1	<0.1
Aroclor 1254	mg/kg	<0.1	<0.1	<0.1	<0.1	<0.1
Aroclor 1260	mg/kg	<0.1	<0.1	<0.1	<0.1	<0.1
Total +ve PCBs (1016-1260)	mg/kg	<0.1	<0.1	<0.1	<0.1	<0.1
Surrogate TCLMX	%	79	76	77	78	78

PCBs in Soil						
Our Reference		180606-6	180606-7	180606-8	180606-9	180606-10
Your Reference	UNITS	BH3/0.05	BH3/0.8	BH4/0.3	BH4/0.5	D3
Date Sampled		20/11/2017	20/11/2017	21/11/2017	21/11/2017	21/11/2017
Type of sample		Soil	Soil	Soil	Soil	Soil
Date extracted	-	27/11/2017	27/11/2017	27/11/2017	27/11/2017	27/11/2017
Date analysed	-	28/11/2017	28/11/2017	28/11/2017	28/11/2017	28/11/2017
Aroclor 1016	mg/kg	<0.1	<0.1	<0.1	<0.1	<0.1
Aroclor 1221	mg/kg	<0.1	<0.1	<0.1	<0.1	<0.1
Aroclor 1232	mg/kg	<0.1	<0.1	<0.1	<0.1	<0.1
Aroclor 1242	mg/kg	<0.1	<0.1	<0.1	<0.1	<0.1
Aroclor 1248	mg/kg	<0.1	<0.1	<0.1	<0.1	<0.1
Aroclor 1254	mg/kg	<0.1	<0.1	<0.1	<0.1	<0.1
Aroclor 1260	mg/kg	<0.1	<0.1	<0.1	<0.1	<0.1
Total +ve PCBs (1016-1260)	mg/kg	<0.1	<0.1	<0.1	<0.1	<0.1
Surrogate TCLMX	%	77	78	76	81	78

Acid Extractable metals in soil						
Our Reference		180606-1	180606-2	180606-3	180606-4	180606-5
Your Reference	UNITS	BH1/0.2	BH1/0.45	BH2/0.1	BH2/0.5	BH2/0.7
Date Sampled		20/11/2017	20/11/2017	20/11/2017	20/11/2017	20/11/2017
Type of sample		Soil	Soil	Soil	Soil	Soil
Date prepared	-	27/11/2017	27/11/2017	27/11/2017	27/11/2017	27/11/2017
Date analysed	-	27/11/2017	27/11/2017	27/11/2017	27/11/2017	27/11/2017
Arsenic	mg/kg	<4	4	7	13	10
Cadmium	mg/kg	<0.4	<0.4	<0.4	<0.4	<0.4
Chromium	mg/kg	6	28	34	65	58
Copper	mg/kg	5	<1	18	<1	<1
Iron	mg/kg	6,800	37,000	39,000	79,000	73,000
Mercury	mg/kg	<0.1	<0.1	<0.1	<0.1	<0.1
Manganese	mg/kg	120	26	87	6	6
Nickel	mg/kg	3	3	6	2	2
Lead	mg/kg	20	19	100	20	24
Zinc	mg/kg	51	6	81	2	4

Acid Extractable metals in soil						
Our Reference		180606-6	180606-7	180606-8	180606-9	180606-10
Your Reference	UNITS	BH3/0.05	BH3/0.8	BH4/0.3	BH4/0.5	D3
Date Sampled		20/11/2017	20/11/2017	21/11/2017	21/11/2017	21/11/2017
Type of sample		Soil	Soil	Soil	Soil	Soil
Date prepared	-	27/11/2017	27/11/2017	27/11/2017	27/11/2017	27/11/2017
Date analysed	-	27/11/2017	27/11/2017	27/11/2017	27/11/2017	27/11/2017
Arsenic	mg/kg	6	7	8	8	9
Cadmium	mg/kg	<0.4	<0.4	<0.4	<0.4	<0.4
Chromium	mg/kg	22	47	35	38	28
Copper	mg/kg	20	<1	8	<1	14
Iron	mg/kg	27,000	60,000	53,000	60,000	40,000
Mercury	mg/kg	0.2	<0.1	<0.1	<0.1	<0.1
Manganese	mg/kg	150	8	130	19	210
Nickel	mg/kg	6	4	4	3	5
Lead	mg/kg	160	20	88	26	97
Zinc	mg/kg	100	5	83	12	87

Acid Extractable metals in soil		
Our Reference		180606-13
Your Reference	UNITS	BH1/0.2 - [TRIPLICATE]
Date Sampled		20/11/2017
Type of sample		Soil
Date prepared	-	27/11/2017
Date analysed	-	27/11/2017
Arsenic	mg/kg	<4
Cadmium	mg/kg	<0.4
Chromium	mg/kg	5
Copper	mg/kg	2
Iron	mg/kg	8,800
Mercury	mg/kg	<0.1
Manganese	mg/kg	58
Nickel	mg/kg	2
Lead	mg/kg	20
Zinc	mg/kg	33

Moisture						
Our Reference		180606-1	180606-2	180606-3	180606-4	180606-5
Your Reference	UNITS	BH1/0.2	BH1/0.45	BH2/0.1	BH2/0.5	BH2/0.7
Date Sampled		20/11/2017	20/11/2017	20/11/2017	20/11/2017	20/11/2017
Type of sample		Soil	Soil	Soil	Soil	Soil
Date prepared	-	27/11/2017	27/11/2017	27/11/2017	27/11/2017	27/11/2017
Date analysed	-	28/11/2017	28/11/2017	28/11/2017	28/11/2017	28/11/2017
Moisture	%	3.6	19	11	21	20
Moisture						
Our Reference		180606-6	180606-7	180606-8	180606-9	180606-10
Your Reference	UNITS	BH3/0.05	BH3/0.8	BH4/0.3	BH4/0.5	D3
Date Sampled		20/11/2017	20/11/2017	21/11/2017	21/11/2017	21/11/2017
Type of sample		Soil	Soil	Soil	Soil	Soil
Date prepared	-	27/11/2017	27/11/2017	27/11/2017	27/11/2017	27/11/2017
Date analysed	-	28/11/2017	28/11/2017	28/11/2017	28/11/2017	28/11/2017
Moisture	%	13	25	16	16	17

Misc Inorg - Soil			
Our Reference		180606-11	180606-12
Your Reference	UNITS	BH3/2.5-2.95	BH4/1.0-1.45
Date Sampled		20/11/2017	21/11/2017
Type of sample		Soil	Soil
Date prepared	-	27/11/2017	27/11/2017
Date analysed	-	27/11/2017	27/11/2017
pH 1:5 soil:water	pH Units	5.2	4.3
Electrical Conductivity 1:5 soil:water	µS/cm	45	74
Chloride, Cl 1:5 soil:water	mg/kg	23	31
Sulphate, SO4 1:5 soil:water	mg/kg	36	71

Asbestos ID - soils			_	
Our Reference		180606-3	180606-6	180606-8
Your Reference	UNITS	BH2/0.1	BH3/0.05	BH4/0.3
Date Sampled		20/11/2017	20/11/2017	21/11/2017
Type of sample		Soil	Soil	Soil
Date analysed	-	29/11/2017	29/11/2017	29/11/2017
Sample mass tested	g	Approx. 35g	Approx. 40g	Approx. 35g
Sample Description	-	Brown coarse- grained soil & rocks	Brown coarse- grained soil & rocks	Brown coarse- grained soil & rocks
Asbestos ID in soil	-	No asbestos detected at reporting limit of 0.1g/kg Organic fibre	No asbestos detected at reporting limit of 0.1g/kg Organic fibre	No asbestos detected at reporting limit of 0.1g/kg Organic fibre
		detected	detected	detected
Trace Analysis	-	No asbestos detected	No asbestos detected	No asbestos detected

Method ID	Methodology Summary
ASB-001	Asbestos ID - Qualitative identification of asbestos in bulk samples using Polarised Light Microscopy and Dispersion Staining Techniques including Synthetic Mineral Fibre and Organic Fibre as per Australian Standard 4964-2004.
Inorg-001	pH - Measured using pH meter and electrode in accordance with APHA latest edition, 4500-H+. Please note that the results for water analyses are indicative only, as analysis outside of the APHA storage times.
Inorg-002	Conductivity and Salinity - measured using a conductivity cell at 25°C in accordance with APHA latest edition 2510 and Rayment & Lyons.
Inorg-008	Moisture content determined by heating at 105+/-5 °C for a minimum of 12 hours.
Inorg-081	Anions - a range of Anions are determined by Ion Chromatography, in accordance with APHA latest edition, 4110-B. Alternatively determined by colourimetry/turbidity using Discrete Analyer.
Metals-020	Determination of various metals by ICP-AES.
Metals-021	Determination of Mercury by Cold Vapour AAS.
Org-003	Soil samples are extracted with Dichloromethane/Acetone and waters with Dichloromethane and analysed by GC-FID. F2 = (>C10-C16)-Naphthalene as per NEPM B1 Guideline on Investigation Levels for Soil and Groundwater (HSLs Tables 1A (3, 4)). Note Naphthalene is determined from the VOC analysis.
Org-003	Soil samples are extracted with Dichloromethane/Acetone and waters with Dichloromethane and analysed by GC-FID.
	F2 = (>C10-C16)-Naphthalene as per NEPM B1 Guideline on Investigation Levels for Soil and Groundwater (HSLs Tables 1A (3, 4)). Note Naphthalene is determined from the VOC analysis.
	Note, the Total +ve TRH PQL is reflective of the lowest individual PQL and is therefore "Total +ve TRH" is simply a sum of the positive individual TRH fractions (>C10-C40).
Org-005	Soil samples are extracted with dichloromethane/acetone and waters with dichloromethane and analysed by GC with dual ECD's.
Org-005	Soil samples are extracted with dichloromethane/acetone and waters with dichloromethane and analysed by GC with dual ECD's. Note, the Total +ve reported DDD+DDE+DDT PQL is reflective of the lowest individual PQL and is therefore simply a sum of the positive individually report DDD+DDE+DDT.
Org-006	Soil samples are extracted with dichloromethane/acetone and waters with dichloromethane and analysed by GC-ECD.
Org-006	Soil samples are extracted with dichloromethane/acetone and waters with dichloromethane and analysed by GC-ECD. Note, the Total +ve PCBs PQL is reflective of the lowest individual PQL and is therefore" Total +ve PCBs" is simply a sum of the positive individual PCBs.
Org-008	Soil samples are extracted with dichloromethane/acetone and waters with dichloromethane and analysed by GC with dual ECD's.

Method ID	Methodology Summary
Org-012	Soil samples are extracted with Dichloromethane/Acetone and waters with Dichloromethane and analysed by GC-MS. Benzo(a)pyrene TEQ as per NEPM B1 Guideline on Investigation Levels for Soil and Groundwater - 2013. For soil results:- 1. 'EQ PQL'values are assuming all contributing PAHs reported as <pql actually="" are="" at="" conservative<br="" is="" most="" pql.="" the="" this="">approach and can give false positive TEQs given that PAHs that contribute to the TEQ calculation may not be present. 2. 'EQ zero'values are assuming all contributing PAHs reported as <pql and<br="" approach="" are="" conservative="" is="" least="" the="" this="" zero.="">is more susceptible to false negative TEQs when PAHs that contribute to the TEQ calculation are present but below PQL. 3. 'EQ half PQL'values are assuming all contributing PAHs reported as <pql a="" are="" half="" hence="" mid-point<br="" pql.="" stipulated="" the="">between the most and least conservative approaches above. Note, the Total +ve PAHs PQL is reflective of the lowest individual PQL and is therefore "Total +ve PAHs" is simply a sum of the positive individual PAHs.</pql></pql></pql>
Org-014	Soil samples are extracted with methanol and spiked into water prior to analysing by purge and trap GC-MS.
Org-016	Soil samples are extracted with methanol and spiked into water prior to analysing by purge and trap GC-MS. Water samples are analysed directly by purge and trap GC-MS. F1 = (C6-C10)-BTEX as per NEPM B1 Guideline on Investigation Levels for Soil and Groundwater.
Org-016	Soil samples are extracted with methanol and spiked into water prior to analysing by purge and trap GC-MS. Water samples are analysed directly by purge and trap GC-MS. F1 = (C6-C10)-BTEX as per NEPM B1 Guideline on Investigation Levels for Soil and Groundwater. Note, the Total +ve Xylene PQL is reflective of the lowest individual PQL and is therefore "Total +ve Xylenes" is simply a sum of the positive individual Xylenes.

QUALITY CONT	ROL: vTRH	(C6-C10)	/BTEXN in Soil		Duplicate					Spike Recovery %	
Test Description	Units	PQL	Method	Blank	#	Base	Dup.	RPD	LCS-8	180606-2	
Date extracted	-			27/11/2017	1	27/11/2017	27/11/2017		27/11/2017	27/11/2017	
Date analysed	-			29/11/2017	1	29/11/2017	29/11/2017		29/11/2017	29/11/2017	
TRH C ₆ - C ₉	mg/kg	25	Org-016	<25	1	<25	<25	0	94	84	
TRH C ₆ - C ₁₀	mg/kg	25	Org-016	<25	1	<25	<25	0	94	84	
Benzene	mg/kg	0.2	Org-016	<0.2	1	<0.2	<0.2	0	75	67	
Toluene	mg/kg	0.5	Org-016	<0.5	1	<0.5	<0.5	0	89	80	
Ethylbenzene	mg/kg	1	Org-016	<1	1	<1	<1	0	100	89	
m+p-xylene	mg/kg	2	Org-016	<2	1	<2	<2	0	102	92	
o-Xylene	mg/kg	1	Org-016	<1	1	<1	<1	0	103	92	
naphthalene	mg/kg	1	Org-014	<1	1	<1	<1	0	[NT]	[NT]	
Surrogate aaa-Trifluorotoluene	%		Org-016	107	1	101	97	4	101	97	

QUALITY CO	NTROL: svT	RH (C10	-C40) in Soil			Du	plicate		Spike Re	Spike Recovery %	
Test Description	Units	PQL	Method	Blank	#	Base	Dup.	RPD	LCS-8	180606-2	
Date extracted	-			27/11/2017	1	27/11/2017	27/11/2017		27/11/2017	27/11/2017	
Date analysed	-			28/11/2017	1	28/11/2017	28/11/2017		28/11/2017	28/11/2017	
TRH C ₁₀ - C ₁₄	mg/kg	50	Org-003	<50	1	<50	<50	0	116	102	
TRH C ₁₅ - C ₂₈	mg/kg	100	Org-003	<100	1	<100	<100	0	111	101	
TRH C ₂₉ - C ₃₆	mg/kg	100	Org-003	<100	1	<100	<100	0	94	89	
TRH >C ₁₀ -C ₁₆	mg/kg	50	Org-003	<50	1	<50	<50	0	116	102	
TRH >C ₁₆ -C ₃₄	mg/kg	100	Org-003	<100	1	<100	<100	0	111	101	
TRH >C ₃₄ -C ₄₀	mg/kg	100	Org-003	<100	1	<100	<100	0	94	89	
Surrogate o-Terphenyl	%		Org-003	80	1	81	79	2	85	77	

QUAL	ITY CONTRC	L: PAHs	in Soil			Du	plicate		Spike Re	covery %
Test Description	Units	PQL	Method	Blank	#	Base	Dup.	RPD	LCS-8	180606-2
Date extracted	-			27/11/2017	1	27/11/2017	27/11/2017		27/11/2017	27/11/2017
Date analysed	-			28/11/2017	1	28/11/2017	28/11/2017		28/11/2017	28/11/2017
Naphthalene	mg/kg	0.1	Org-012	<0.1	1	<0.1	<0.1	0	94	91
Acenaphthylene	mg/kg	0.1	Org-012	<0.1	1	<0.1	<0.1	0	[NT]	[NT]
Acenaphthene	mg/kg	0.1	Org-012	<0.1	1	<0.1	<0.1	0	[NT]	[NT]
Fluorene	mg/kg	0.1	Org-012	<0.1	1	<0.1	<0.1	0	98	96
Phenanthrene	mg/kg	0.1	Org-012	<0.1	1	<0.1	0.1	0	99	91
Anthracene	mg/kg	0.1	Org-012	<0.1	1	<0.1	<0.1	0	[NT]	[NT]
Fluoranthene	mg/kg	0.1	Org-012	<0.1	1	0.2	0.3	40	94	85
Pyrene	mg/kg	0.1	Org-012	<0.1	1	0.2	0.3	40	101	93
Benzo(a)anthracene	mg/kg	0.1	Org-012	<0.1	1	<0.1	0.1	0	[NT]	[NT]
Chrysene	mg/kg	0.1	Org-012	<0.1	1	<0.1	0.2	67	105	97
Benzo(b,j+k)fluoranthene	mg/kg	0.2	Org-012	<0.2	1	<0.2	0.2	0	[NT]	[NT]
Benzo(a)pyrene	mg/kg	0.05	Org-012	<0.05	1	0.06	0.1	50	92	82
Indeno(1,2,3-c,d)pyrene	mg/kg	0.1	Org-012	<0.1	1	<0.1	<0.1	0	[NT]	[NT]
Dibenzo(a,h)anthracene	mg/kg	0.1	Org-012	<0.1	1	<0.1	<0.1	0	[NT]	[NT]
Benzo(g,h,i)perylene	mg/kg	0.1	Org-012	<0.1	1	<0.1	<0.1	0	[NT]	[NT]
Surrogate p-Terphenyl-d14	%		Org-012	104	1	91	98	7	114	111

QUALITY CONT	ROL: Organc	chlorine I	Pesticides in soil			Du	plicate		Spike Re	covery %
Test Description	Units	PQL	Method	Blank	#	Base	Dup.	RPD	LCS-8	180606-2
Date extracted	-			27/11/2017	1	27/11/2017	27/11/2017		27/11/2017	27/11/2017
Date analysed	-			28/11/2017	1	28/11/2017	28/11/2017		28/11/2017	28/11/2017
НСВ	mg/kg	0.1	Org-005	<0.1	1	<0.1	<0.1	0	[NT]	[NT]
alpha-BHC	mg/kg	0.1	Org-005	<0.1	1	<0.1	<0.1	0	83	95
gamma-BHC	mg/kg	0.1	Org-005	<0.1	1	<0.1	<0.1	0	[NT]	[NT]
beta-BHC	mg/kg	0.1	Org-005	<0.1	1	<0.1	<0.1	0	88	101
Heptachlor	mg/kg	0.1	Org-005	<0.1	1	<0.1	<0.1	0	90	102
delta-BHC	mg/kg	0.1	Org-005	<0.1	1	<0.1	<0.1	0	[NT]	[NT]
Aldrin	mg/kg	0.1	Org-005	<0.1	1	<0.1	<0.1	0	78	89
Heptachlor Epoxide	mg/kg	0.1	Org-005	<0.1	1	<0.1	<0.1	0	80	93
gamma-Chlordane	mg/kg	0.1	Org-005	<0.1	1	<0.1	<0.1	0	[NT]	[NT]
alpha-chlordane	mg/kg	0.1	Org-005	<0.1	1	<0.1	<0.1	0	[NT]	[NT]
Endosulfan I	mg/kg	0.1	Org-005	<0.1	1	<0.1	<0.1	0	[NT]	[NT]
pp-DDE	mg/kg	0.1	Org-005	<0.1	1	<0.1	<0.1	0	92	110
Dieldrin	mg/kg	0.1	Org-005	<0.1	1	<0.1	<0.1	0	85	100
Endrin	mg/kg	0.1	Org-005	<0.1	1	<0.1	<0.1	0	77	91
pp-DDD	mg/kg	0.1	Org-005	<0.1	1	<0.1	<0.1	0	98	107
Endosulfan II	mg/kg	0.1	Org-005	<0.1	1	<0.1	<0.1	0	[NT]	[NT]
pp-DDT	mg/kg	0.1	Org-005	<0.1	1	<0.1	<0.1	0	[NT]	[NT]
Endrin Aldehyde	mg/kg	0.1	Org-005	<0.1	1	<0.1	<0.1	0	[NT]	[NT]
Endosulfan Sulphate	mg/kg	0.1	Org-005	<0.1	1	<0.1	<0.1	0	75	92
Methoxychlor	mg/kg	0.1	Org-005	<0.1	1	<0.1	<0.1	0	[NT]	[NT]
Surrogate TCMX	%		Org-005	77	1	79	79	0	97	107

QUALITY CONT	ROL: Organ	ophospho	orus Pesticides			Du	plicate		Spike Re	covery %
Test Description	Units	PQL	Method	Blank	#	Base	Dup.	RPD	LCS-8	180606-2
Date extracted	-			27/11/2017	1	27/11/2017	27/11/2017		27/11/2017	27/11/2017
Date analysed	-			28/11/2017	1	28/11/2017	28/11/2017		28/11/2017	28/11/2017
Azinphos-methyl (Guthion)	mg/kg	0.1	Org-008	<0.1	1	<0.1	<0.1	0	[NT]	[NT]
Bromophos-ethyl	mg/kg	0.1	Org-008	<0.1	1	<0.1	<0.1	0	[NT]	[NT]
Chlorpyriphos	mg/kg	0.1	Org-008	<0.1	1	<0.1	<0.1	0	121	116
Chlorpyriphos-methyl	mg/kg	0.1	Org-008	<0.1	1	<0.1	<0.1	0	[NT]	[NT]
Diazinon	mg/kg	0.1	Org-008	<0.1	1	<0.1	<0.1	0	[NT]	[NT]
Dichlorvos	mg/kg	0.1	Org-008	<0.1	1	<0.1	<0.1	0	100	110
Dimethoate	mg/kg	0.1	Org-008	<0.1	1	<0.1	<0.1	0	[NT]	[NT]
Ethion	mg/kg	0.1	Org-008	<0.1	1	<0.1	<0.1	0	122	102
Fenitrothion	mg/kg	0.1	Org-008	<0.1	1	<0.1	<0.1	0	108	123
Malathion	mg/kg	0.1	Org-008	<0.1	1	<0.1	<0.1	0	97	125
Parathion	mg/kg	0.1	Org-008	<0.1	1	<0.1	<0.1	0	118	114
Ronnel	mg/kg	0.1	Org-008	<0.1	1	<0.1	<0.1	0	113	122
Surrogate TCMX	%		Org-008	77	1	79	79	0	79	80

QUALIT	Y CONTRO	L: PCBs	in Soil			Du	plicate		Spike Recovery %	
Test Description	Units	PQL	Method	Blank	#	Base	Dup.	RPD	LCS-8	180606-2
Date extracted	-			27/11/2017	1	27/11/2017	27/11/2017		27/11/2017	27/11/2017
Date analysed	-			28/11/2017	1	28/11/2017	28/11/2017		28/11/2017	28/11/2017
Aroclor 1016	mg/kg	0.1	Org-006	<0.1	1	<0.1	<0.1	0		[NT]
Aroclor 1221	mg/kg	0.1	Org-006	<0.1	1	<0.1	<0.1	0		[NT]
Aroclor 1232	mg/kg	0.1	Org-006	<0.1	1	<0.1	<0.1	0		[NT]
Aroclor 1242	mg/kg	0.1	Org-006	<0.1	1	<0.1	<0.1	0		[NT]
Aroclor 1248	mg/kg	0.1	Org-006	<0.1	1	<0.1	<0.1	0		[NT]
Aroclor 1254	mg/kg	0.1	Org-006	<0.1	1	<0.1	<0.1	0	122	130
Aroclor 1260	mg/kg	0.1	Org-006	<0.1	1	<0.1	<0.1	0		[NT]
Surrogate TCLMX	%		Org-006	77	1	79	79	0	79	80

QUALITY CONTROL: Acid Extractable metals in soil					Duplicate				Spike Recovery %	
Test Description	Units	PQL	Method	Blank	#	Base	Dup.	RPD	LCS-8	180606-2
Date prepared	-			27/11/2017	1	27/11/2017	27/11/2017		27/11/2017	27/11/2017
Date analysed	-			27/11/2017	1	27/11/2017	27/11/2017		27/11/2017	27/11/2017
Arsenic	mg/kg	4	Metals-020	<4	1	<4	<4	0	110	84
Cadmium	mg/kg	0.4	Metals-020	<0.4	1	<0.4	<0.4	0	103	89
Chromium	mg/kg	1	Metals-020	<1	1	6	4	40	107	95
Copper	mg/kg	1	Metals-020	<1	1	5	3	50	100	96
Iron	mg/kg	1	Metals-020	<1	1	6800	3700	59	103	#
Mercury	mg/kg	0.1	Metals-021	<0.1	1	<0.1	<0.1	0	99	103
Manganese	mg/kg	1	Metals-020	<1	1	120	62	64	125	107
Nickel	mg/kg	1	Metals-020	<1	1	3	2	40	104	90
Lead	mg/kg	1	Metals-020	<1	1	20	19	5	103	89
Zinc	mg/kg	1	Metals-020	<1	1	51	32	46	102	85

QUALITY CONTROL: Misc Inorg - Soil					Duplicate			Spike Recovery %		
Test Description	Units	PQL	Method	Blank	#	Base	Dup.	RPD	LCS-1	[NT]
Date prepared	-			27/11/2017	[NT]	[NT]	[NT]	[NT]	27/11/2017	
Date analysed	-			27/11/2017	[NT]	[NT]	[NT]	[NT]	27/11/2017	
pH 1:5 soil:water	pH Units		Inorg-001	[NT]	[NT]	[NT]	[NT]	[NT]	102	
Electrical Conductivity 1:5 soil:water	µS/cm	1	Inorg-002	<1	[NT]	[NT]	[NT]	[NT]	98	
Chloride, Cl 1:5 soil:water	mg/kg	10	Inorg-081	<10	[NT]	[NT]	[NT]	[NT]	102	
Sulphate, SO4 1:5 soil:water	mg/kg	10	Inorg-081	<10	[NT]	[NT]	[NT]	[NT]	109	[NT]

Result Definiti	Result Definitions					
NT	Not tested					
NA	Test not required					
INS	Insufficient sample for this test					
PQL	Practical Quantitation Limit					
<	Less than					
>	Greater than					
RPD	Relative Percent Difference					
LCS	Laboratory Control Sample					
NS	Not specified					
NEPM	National Environmental Protection Measure					
NR	Not Reported					

Quality Control Definitions					
Blank	This is the component of the analytical signal which is not derived from the sample but from reagents, glassware etc, can be determined by processing solvents and reagents in exactly the same manner as for samples.				
Duplicate	This is the complete duplicate analysis of a sample from the process batch. If possible, the sample selected should be one where the analyte concentration is easily measurable.				
Matrix Spike	A portion of the sample is spiked with a known concentration of target analyte. The purpose of the matrix spike is to monitor the performance of the analytical method used and to determine whether matrix interferences exist.				
LCS (Laboratory Control Sample)	This comprises either a standard reference material or a control matrix (such as a blank sand or water) fortified with analytes representative of the analyte class. It is simply a check sample.				
Surrogate Spike	Surrogates are known additions to each sample, blank, matrix spike and LCS in a batch, of compounds which are similar to the analyte of interest, however are not expected to be found in real samples.				
Australian Drinking Water Guidelines recommend that Thermotolerant Coliform. Faecal Enterococci, & E.Coli levels are less than					

Australian Drinking Water Guidelines recommend that Thermotolerant Coliform, Faecal Enterococci, & E.Coli levels are less than 1cfu/100mL. The recommended maximums are taken from "Australian Drinking Water Guidelines", published by NHMRC & ARMC 2011.

Laboratory Acceptance Criteria

Duplicate sample and matrix spike recoveries may not be reported on smaller jobs, however, were analysed at a frequency to meet or exceed NEPM requirements. All samples are tested in batches of 20. The duplicate sample RPD and matrix spike recoveries for the batch were within the laboratory acceptance criteria.

Filters, swabs, wipes, tubes and badges will not have duplicate data as the whole sample is generally extracted during sample extraction.

Spikes for Physical and Aggregate Tests are not applicable.

For VOCs in water samples, three vials are required for duplicate or spike analysis.

Duplicates: <5xPQL - any RPD is acceptable; >5xPQL - 0-50% RPD is acceptable.

Matrix Spikes, LCS and Surrogate recoveries: Generally 70-130% for inorganics/metals; 60-140% for organics (+/-50% surrogates) and 10-140% for labile SVOCs (including labile surrogates), ultra trace organics and speciated phenols is acceptable.

In circumstances where no duplicate and/or sample spike has been reported at 1 in 10 and/or 1 in 20 samples respectively, the sample volume submitted was insufficient in order to satisfy laboratory QA/QC protocols.

When samples are received where certain analytes are outside of recommended technical holding times (THTs), the analysis has proceeded. Where analytes are on the verge of breaching THTs, every effort will be made to analyse within the THT or as soon as practicable.

Where sampling dates are not provided, Envirolab are not in a position to comment on the validity of the analysis where recommended technical holding times may have been breached.

Measurement Uncertainty estimates are available for most tests upon request.

Report Comments

Acid Extractable Metals in Soil: # Percent recovery is not possible to report due to the high concentration of the element/s in the sample/s. However an acceptable recovery was obtained for the LCS.

Acid Extractable Metals in Soil: The laboratory RPD acceptance criteria has been exceeded for 180606-1 for Fe and Mn. Therefore a triplicate result has been issued as laboratory sample number 180606-13.

Asbestos: A portion of the supplied sample was sub-sampled for asbestos analysis according to Envirolab procedures. We cannot guarantee that this sub-sample is indicative of the entire sample. Envirolab recommends supplying 40-50g of sample in its own container.

Note: Samples 180606-3, 6 & 8 were sub-sampled from jars provided by the client.



Envirolab Services Pty Ltd ABN 37 112 535 645 12 Ashley St Chatswood NSW 2067 ph 02 9910 6200 fax 02 9910 6201 customerservice@envirolab.com.au www.envirolab.com.au

CERTIFICATE OF ANALYSIS 180606-A

Client Details	
Client	Douglas Partners Newcastle
Attention	Michael Gawn
Address	Box 324 Hunter Region Mail Centre, Newcastle, NSW, 2310

Sample Details	
Your Reference	91234, Chatswood
Number of Samples	Additional testing 1 sample
Date samples received	24/11/2017
Date completed instructions received	04/12/2017

Analysis Details

Please refer to the following pages for results, methodology summary and quality control data.

Samples were analysed as received from the client. Results relate specifically to the samples as received.

Results are reported on a dry weight basis for solids and on an as received basis for other matrices.

Report Details					
Date results requested by	11/12/2017				
Date of Issue	07/12/2017				
NATA Accreditation Number 2901. This document shall not be reproduced except in full.					
Accredited for compliance with ISO/IEC 17025 - Testing. Tests not covered by NATA are denoted with *					

Results Approved By Long Pham, Team Leader, Metals

Authorised By

کھ

David Springer, General Manager



Metals in TCLP USEPA1311		
Our Reference		180606-A-6
Your Reference	UNITS	BH3/0.05
Date Sampled		20/11/2017
Type of sample		Soil
Date extracted	-	05/12/2017
Date analysed	-	05/12/2017
pH of soil for fluid# determ.	pH units	7.4
pH of soil TCLP (after HCI)	pH units	1.5
Extraction fluid used	-	1
pH of final Leachate	pH units	5.0
Lead in TCLP	mg/L	0.04

Method ID	Methodology Summary
EXTRACT.7	Toxicity Characteristic Leaching Procedure (TCLP) using Zero Headspace Extraction (zHE) using AS4439 and USEPA 1311.
Inorg-001	pH - Measured using pH meter and electrode in accordance with APHA latest edition, 4500-H+. Please note that the results for water analyses are indicative only, as analysis outside of the APHA storage times.
Inorg-004	Toxicity Characteristic Leaching Procedure (TCLP) using in house method INORG-004.
Metals-020 ICP-AES	Determination of various metals by ICP-AES.

Client Reference: 91234, Chatswood

QUALITY CON	TROL: Metal	s in TCLF		Du	Spike Recovery %					
Test Description	Units	PQL	Method	Blank	#	Base	Dup.	RPD	LCS-W1	[NT]
Date extracted	-			05/12/2017	[NT]	[NT]		[NT]	05/12/2017	[NT]
Date analysed	-			05/12/2017	[NT]	[NT]		[NT]	05/12/2017	[NT]
Lead in TCLP	mg/L	0.03	Metals-020 ICP- AES	<0.03	[NT]	[NT]		[NT]	93	[NT]

Client Reference: 91234, Chatswood

Result Definiti	ons
NT	Not tested
NA	Test not required
INS	Insufficient sample for this test
PQL	Practical Quantitation Limit
<	Less than
>	Greater than
RPD	Relative Percent Difference
LCS	Laboratory Control Sample
NS	Not specified
NEPM	National Environmental Protection Measure
NR	Not Reported

Quality Contro	ol Definitions
Blank	This is the component of the analytical signal which is not derived from the sample but from reagents, glassware etc, can be determined by processing solvents and reagents in exactly the same manner as for samples.
Duplicate	This is the complete duplicate analysis of a sample from the process batch. If possible, the sample selected should be one where the analyte concentration is easily measurable.
Matrix Spike	A portion of the sample is spiked with a known concentration of target analyte. The purpose of the matrix spike is to monitor the performance of the analytical method used and to determine whether matrix interferences exist.
LCS (Laboratory Control Sample)	This comprises either a standard reference material or a control matrix (such as a blank sand or water) fortified with analytes representative of the analyte class. It is simply a check sample.
Surrogate Spike	Surrogates are known additions to each sample, blank, matrix spike and LCS in a batch, of compounds which are similar to the analyte of interest, however are not expected to be found in real samples.
Australian Drinking	Water Guidelines recommend that Thermotolerant Coliform. Faecal Enterococci. & E.Coli levels are less than

Australian Drinking Water Guidelines recommend that Thermotolerant Coliform, Faecal Enterococci, & E.Coli levels are less than 1cfu/100mL. The recommended maximums are taken from "Australian Drinking Water Guidelines", published by NHMRC & ARMC 2011.

Laboratory Acceptance Criteria

Duplicate sample and matrix spike recoveries may not be reported on smaller jobs, however, were analysed at a frequency to meet or exceed NEPM requirements. All samples are tested in batches of 20. The duplicate sample RPD and matrix spike recoveries for the batch were within the laboratory acceptance criteria.

Filters, swabs, wipes, tubes and badges will not have duplicate data as the whole sample is generally extracted during sample extraction.

Spikes for Physical and Aggregate Tests are not applicable.

For VOCs in water samples, three vials are required for duplicate or spike analysis.

Duplicates: <5xPQL - any RPD is acceptable; >5xPQL - 0-50% RPD is acceptable.

Matrix Spikes, LCS and Surrogate recoveries: Generally 70-130% for inorganics/metals; 60-140% for organics (+/-50% surrogates) and 10-140% for labile SVOCs (including labile surrogates), ultra trace organics and speciated phenols is acceptable.

In circumstances where no duplicate and/or sample spike has been reported at 1 in 10 and/or 1 in 20 samples respectively, the sample volume submitted was insufficient in order to satisfy laboratory QA/QC protocols.

When samples are received where certain analytes are outside of recommended technical holding times (THTs), the analysis has proceeded. Where analytes are on the verge of breaching THTs, every effort will be made to analyse within the THT or as soon as practicable.

Where sampling dates are not provided, Envirolab are not in a position to comment on the validity of the analysis where recommended technical holding times may have been breached.

Measurement Uncertainty estimates are available for most tests upon request.

Douglas Partners Geotechnics | Environment | Groundwater

CHAIN OF CUSTODY FIELD SHEET

Project No:	Michae		Ciac	~			91234	Client Pro	ject	Nam	e:	Proposed	Unit devel	opment			
Client:	MPG AU PTY LTD												3				
Project Mana	ger:	Mic	hael G	awn				1.4					DP Lab F	leceived	By:		Date:
Do samples c	ontain 'pote	entia	I' HBN	I? Ye	s II N	lo Li (l	f YES	, then hand	lle, tr	anspo	ort and store	in accordan	ce with FP	M HAZID)			
					_	Field							DP Lab	F	or Despatch	to	Notes
Sample	Depth	Dup	licate		Sample Type		ainer pe	ASS			Sampling		Storage	Lab 1 ^A	Lab 2 ^B	Lab 3 ^C	
ID	(m)			S - soil W - water		G-g P-pl	lass astic	Samples	By Date		Date	Time	Locn *	Date	Date	Date	
1	0.03		r		Ś	ن _م کا	P		F	ى	20/11/17	7:30	fridge				
	0.2				1	Ĺ	-			<u> </u>		7:41					
	0.45]							7:55					
	0.7											8:05					
2	0.1											8:27					
	0.3											8:33					
	0.5											8:42					
	0.1											8:51					
	10-1.45				1							9:08					
	1.5		V	1								9:17					
3	0.05	מ	1									104 9:46					
	0.3		1							-		9:52					
	0.5							a.				10:01					
	0.8							· · · · ·		1		10:10	_ ,				
	1-0-1.45			١	1	•			V	1		10:19					
												!		1			
														1			<u> </u>

* Default storage: glass containers in fridge, plastic containers shelved, ASS in freezer, water samples in fridge

A Provide name of Lab 1

B Provide name of Lab 2

C Provide name of Lab 3

Douglas Partners Geotechnics | Environment | Groundwater

CHAIN OF CUSTODY FIELD SHEET

Project No:				91234	Client Pro	ject Name) :	Proposed	Unit develo	pment	<u></u>				
Client:	MPG AU I	PTY LTD			Location:			-	3 Ellis Street, Chatswood						
Project Manag	er:	Michael G	awn						DP Lab Re	eceived	Ву: ҄Ъ	<u></u>	Date: 21/11/17		
Do samples co	ontain 'pot	ential' HBN	1? Yes 🗆 N	lo 🗄 (If YES	, then hand	le, transpo	rt and store	in accorda	nce with FPN	(HAZID)					
				Field					DP Lab	Fc	or Despatch	to	Notes		
Sample	Depth	Duplicate	Sample Type	Container Type	ASS		Sampling		Storage	Lab 1 ^A	Lab 2 ^B	Lab 3 ^C			
ID	(m)	Sample	S - soil W - water	G - glass P - plastic	Samples	Ву	Date	Time	Locn *	Date	Date	Date			
4	0.05	D2_	S	G, P	-	DIN	21/11/11	.8:00	Endr						
ļ	0.3	D3						8:10							
/	0.5	R						8:17							
	0.8]						8:24							
	1-0-1.45		V	\checkmark		\overline{V}	V	8:37	V						
· <u> </u>									_						
								<i></i>							
									_						
		·													
												-			
					<u>.</u>										
								<u>. </u>		\ <u> </u>					
		<u> </u>													

* Default storage: glass containers in fridge, plastic containers shelved, ASS in freezer, water samples in fridge

A Provide name of Lab 1

B Provide name of Lab 2

C Provide name of Lab 3

Andrew Fitzsimons

From: Sent: To: Cc: Subject: Jacinta Hurst Monday, 4 December 2017 10:07 AM Michael Gawn Andrew Fitzsimons RE: Chatswood - 180606

1:07 AM ELS: 180606-A Rec: 4/12/17 10:00 TAT: 5 days A

No problem

Regards,

Jacinta Hurst | Laboratory Manager, Sydney | Envirolab Services Pty Ltd

Great Science, Great Service.

12 Ashley Street Chatswood NSW 2067 T 612 9910 6200 F 612 9910 6201 M 0407 003 037 E jhurst@envirolab.com.au | W www.envirolab.com.au

<u>Please note that all samples submitted to the Envirolab Group laboratories will be analysed under the</u> <u>Envirolab Group Terms and Conditions. The Terms and Conditions are accessible by clicking this link</u>

From: Michael Gawn [mailto:Michael.Gawn@douglaspartners.com.au] Sent: Monday, 4 December 2017 10:04 AM To: Jacinta Hurst <JHurst@envirolab.com.au> Subject: Chatswood - 180606

Jacinta,

6

Could you please arrange for leachate testing for lead on the sample from 0.05 m in Bore 3. This relates to your certificate of analysis 180606.

Regards

Michael Gawn | Principal Douglas Partners Pty Ltd | ABN 75 053 980 117 | www.douglaspartners.com.au 15 Callistemon Close Warabrook NSW 2304 | Box 324 Hunter Region Mail Centre NSW 2310 P: 02 4960 9600 | F: 02 4960 9601 | M: 0412 760 942 | E: <u>Michael.Gawn@douglaspartners.com.au</u>





CHAIN OF CUSTODY Despatch Sheet

Project Name:	Chatswood							Contraction of	S. La de	To:	Enviro	lab Ser	vices F	Pty Ltd		
Project No:	91234	[OP Order No:	1.273	133743							nley Str				
DP Contact:	Mchael Ga	wn				alles .					CHAT	swoo	D NSW	2067		
Prior Storage:	Fridge										Ph: 02	9910 6	6200			
										Attn:	Simon	Song				
					-				Ana	lytes	1	1	T			-
Sample ID	Date Sampled	Sample Type	Lab ID	Metals (10)	TRH	втех	РАН	PCB	OCP	OPP	Hd	EC	Chloride	Sulfate		Notes
BH 1 / 0.2	20/11/2017	Soil	f	x	x	x	x	x	x	x						Combo 6
BH 1 / 0.45	20/11/2017	Soil	2	х	x	x	x	x	X	x			nvirolab	Services	-	Combo 6
BH 2/0.1	20/11/2017	Soil	7	х	x	x	x	x	x	x	ENVIRO	AB Ch	tswood N	shley St SW 2067	x	Combo 6a
Bh 2 / 0.5	20/11/2017	Soil	4	x	x	x	x	x	x	x	Job N	: 180	Ph: (02) 9	910 5200		Combo 6
BH 2 / 0.7	20/11/2017	Soil	5	x	x	x	x	x	x	x	Date R	eceived:	54M	117	~	Combo 6
BH 3 / 0.05	20/11/2017	Soil	6	x	x	x	x	x	x	x	Time R	eceived:	12:0	0	x	Combo 6a
BH 3 / 0.8	20/11/2017	Soil	7	x	X	x	x	x	x	x	Temp:	Cool/Amt				Combo 6
BH 4 / 0.3	21/11/2017	Soil	8	x	x	x	x	x	x	x	Cooling	: Ice/Icer	ack roken/No	one	x	Combo 6a
BH 4 / 0.5	21/11/2017	Soil	9	х	x	x	x	x	x	x						Combo 6
D3	21/11/2017	Soil	10	x	x	x	x	x	x	X	1. K. A. 1. 1. 1.			2		Combo 6
BH3 / 2.5 - 2.95	20/11/25017	Soil	11				4.6				x	x	x	X		1
BH 4/ 1.0-1.45	21/11/2017	Soil	12	x			1				x	x	x	X		
PQL Soil		mg/kg														19
PQL Water		mg/L			1	Sec. 24			1						N	
PQL = practical qua # Metals to Analyse Date relinquished:		_	i, Zn, Fe		2	Please return to	michae	date to l.gawn@ uglaspa	douglas tners.co	partners	ceipt of sa s.com.au					rs Pty Ltd Inter Region Mail Centre
Total number of san Turnaround time:	nples in containe Standard		12 ults required by: :	standar	rd	Signatu Date:	re: 24A	1/17	Lab Re	180	0 601	6		NSW 23		601



Report on Preliminary Site Investigation (Contamination) Proposed Unit Development

3 Ellis Street, Chatswood

Quality Assurance (QA) was maintained by:

- Compliance with a Project Quality Plan written for the objectives of the study;
- Using qualified engineers/scientists to undertake the field supervision and sampling;
- Following the Douglas Partners Pty Ltd (DP) operating procedures for sampling, field testing and decontamination as presented in Table 1;
- Using NATA registered laboratories for sample testing that generally utilise standard laboratory methods of the US EPA, the APHA and NSW EPA.

Abbreviation	Procedure Name
FPM LOG	Logging
FPM DECONT	Decontamination of Personnel and Equipment
FPM ENVID	Sample Identification, Handling, Transport and Storage of Contamination Samples
FPM PIDETC	Operation of Field Analysers
FPM ENVSAMP	Sampling of Contaminated Soils

Table 1: Field Procedures

Note to Table 1:

From DP Field Procedures Manual

Quality Control (QC) of the laboratory programme was achieved by the following means:

- Method blanks the laboratory ran reagent blanks to confirm the equipment and standards used were uncontaminated;
- Laboratory replicates the laboratory split samples internally and conducted tests on separate extracts;
- Laboratory spikes samples were spiked by the laboratory with a known concentration of contaminants and subsequently tested for percent recovery.



Discussion

A. Sample Handling and Holding Times

A review of the laboratory reports and chain of custody forms associated with the Supplementary Contamination Assessment indicates the following:

- Samples were received chilled and in good order;
- Samples received were appropriately preserved for all tests;
- VOC/SVOC samples were received in Teflon sealed containers;
- Volatile samples were received with zero headspace;
- Samples were received within recommended holding times.

B. Method Blanks

All method blanks returned results lower than the laboratory detection limit, therefore are acceptable.

C. Laboratory Replicates

The average RPD for individual contaminants ranges from 0% to 50%, with the exception of several PAH results and manganese and iron concentrations in one sample (each). These elevated RPDs may be as a result of differences between small detected concentrations of the PAH and metals and are therefore considered to be acceptable.

D. Laboratory Spikes

Recoveries in the order of 70% to 130% are generally considered to be acceptable for inorganic material and 60% to 140% for organic material. The average percent recovery for individual contaminants ranged from 75% to 122%, which is generally within the quality control objectives. The results should however be qualified and may slightly under-estimate or over-estimate contaminant concentrations in certain samples (ie biased low or high respectively).

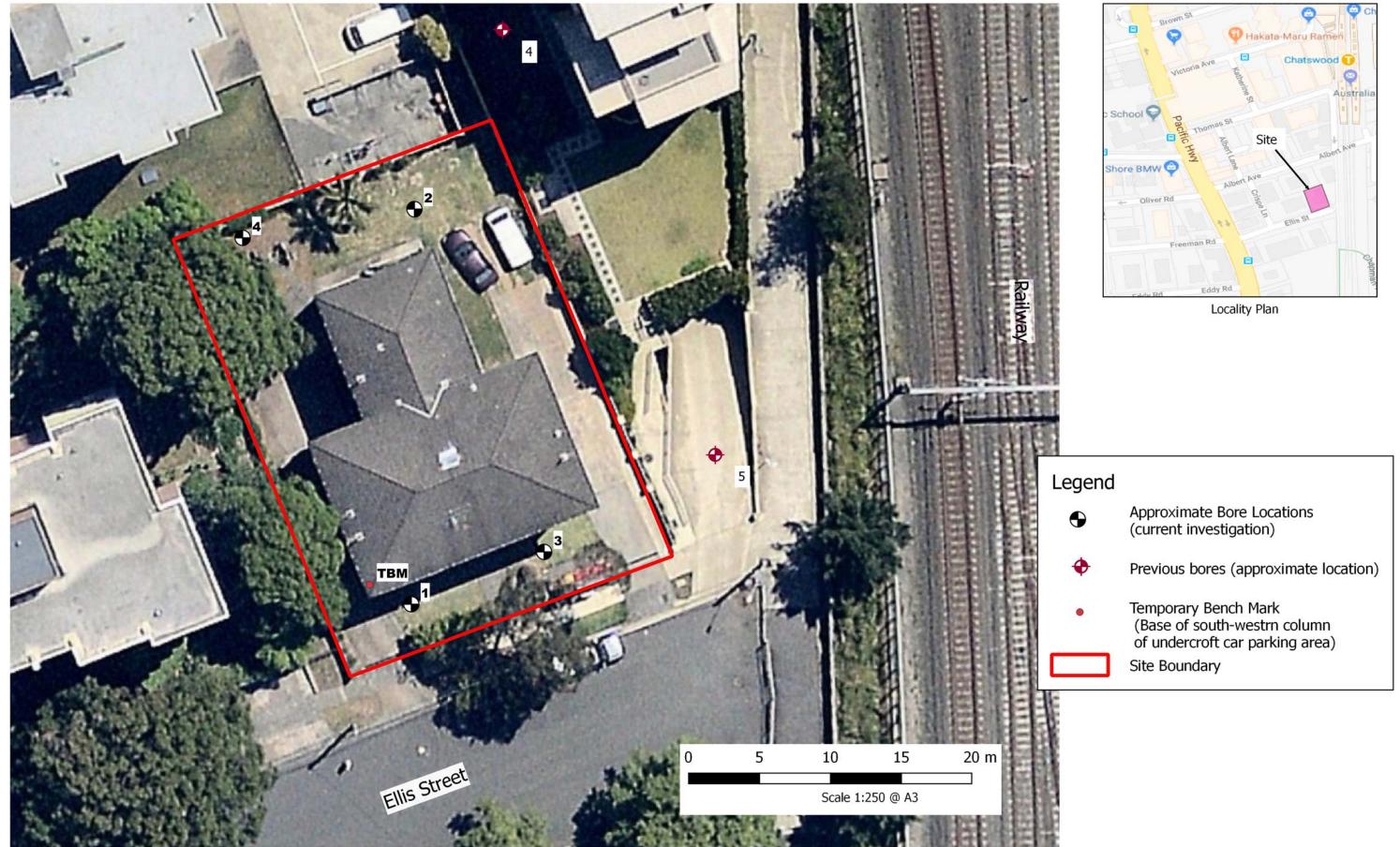
Conclusions

Laboratory replicates were not conducted by the laboratory for this report, however, were analysed at a frequency to meet or exceed NEPM requirements (ie in batches of 20 samples). The duplicate sample (D3 [Bore 4/0.3 m]) RPD for the batch were within the laboratory acceptance criteria.

The accuracy and precision of the soil testing procedures, as inferred by the laboratory QA/QC data is considered to be of sufficient standard to allow the data reported to be used in interpret site contamination conditions.

Appendix E

Drawing 1 – Test Location Plan



Drawing adapted from Nearmap Image



CLIENT:	MPG AU Pty Ltd							
OFFICE:	Newcastle	DRAWN BY:						
SCALE:	1:250 @ A3	DATE:	22.11.2017					

Test Location Plan Proposed Unit Development 3 Ellis Street, Chatswood





PROJECT No: 91234.00 DRAWING No: 1

REVISION:

0